77 51 64 .0 lear 64 42 53 .0 Clear

72 42 57 .0 PC 56 51 51 01 Cld

68 39 41

77 53 65

22... 78 49 64 .0 Clear 23... 96 52 74 .0 Clear 24... 82 54 68 .0 Clear 25... 86 60 73 .0 PC

0 Clear

01 Cldy

O PC

ATMO HERIC PRESSURE. RECIPITATION. (Reduced to sea level; inches and hundredths.) Mean 29 95; highest 30 29, date 3rd. Lowest 29.45, dat e 30th TEMPERATURE. Lowest 362, date 19th Highest 962, date 23rd. Greatest daily range 44, date 23. Least daily range 3, date 5th.

1901 602 1904 622 1902 589 1905 612 1890 62> 1893 630 1896 59 ⊃ 1899 620 1894 63= 1903 580 1900 622 1897 70□

Mean for this month for 17 years 622 Absolute maximum for this month for 17 years 1022 Absolute Minimum for this month for 17 years 212

PRECIPITATION.

Total this month 1 45; snowfall .00, Greatest precipitation in 24 hours .82 date 8-9 Snow on the ground at the end of the month 0.

50 50 67 .00 PC

80 48 64 01 Clear

81 55 68 82 PC

84 59 72 T PC

88 54 71 T Cley

94 58 76 .0 Cle

69 52 60 T PC

4 82 58 70 .0 Cle

15 85 53 69 .06 f

16 73 52 62 .0

17 84 50 67 .50

18 61 42 52 .07

19 72 36 54 .0

20 89 46 68 .f

21 85 45 65 Total precipitation this month in 1889 1 71 1892 0 46 1895 1.25 1898 0.64 1901 4.06 1904 1.10 1890 0.68 1893 0.06 1896 2.73 1899 0.10 1902 0.25 1905 1.15 1891 0.40 1894 .36 1897 0.67 1900 0.86 1903 1.70

WIND.

Prevailing direction SE; total movement 7649 miles; average hourly velocity 11; maximum velocity (for five minutes) 44 miles per hour from S on the 29th.

WEATHER.

Number of clear days 16: partly cloudy 11; cloudy 3; on which .01 inch, or more, of precipitation occurred 7.

Weather Data.

The following data, covering a per-

iod of 15 years, have been complied

from the Weather Bureau records at

Valentine, Nebr. They are issued to

show the conditions that have pre-

vailed, during the month in question,

for the above period of years, but

must not be construed as a forecast

of the weather conditions for the

October.

TEMPERATURE.

The warmest month was that of 1900

The coldest month was that of 1898

The highest was 94° on 1st, 1899

PRECIPITATION.

Average number of days with .01

The greatest monthly precipitation

The least monthly precipitation

The greatest amount of precipita-

The greatest amount of snowfall

recorded in any 24 consecutive hours

(record extending to winter of 1884-85

CLOUDS AMD WEATHER

WIND.

The prevailing winds have been

The average hourly velocity of the

The highest velocity of the wind

JOHN J. M'LEAN,

Observer Weather Bureau.

was 48 miles from the N on 3, 1894

Half Rates to Los Angeles,

California,

Via the North-western Line. Ex-

cursion tickets will be sold at one

fare for the round trip, from all

stations to Los Angeles, October 17

to 21, inclusive, with favorable re-

turn limits, on account of W. C. T.

U. convention. Three fast trains to

the Pacific Coast daily. "The Ov-

erland Limited" (electric lighted

throughout), less than three days

enroute. Another fast train is

"The California Express" with

drawing room and tourist sleeping

cars. The best of everything. For

rates, tickets, etc, apply to agents

Chicago & North-western Ry. 865

R.I.P.A.N.S Tabules

Doctors find

A good prescription

For mankind

The 5-cent package s enough for usual occas-

50 YEARS

EXPERIENCE

TRACE MARKS

DESIGNS

COPYRIGHTS &c.

sions. The family bottle (60 cents) contains a

Anyone sending a sketch and description may quickly ascertain our opinion free whether an invention is probably patentable. Communica-tions strictly confidential. Handbook on Patents

sent free. Oldest agency for securing patents.

Patents taken through Munn & Co. receive special notice, without charge, in the

A handsomely illustrated weekly. Largest cir

culation of any scientific journal. Terms, \$3 year; four months, \$1. Sold by all newsdealers

MIJNN & CO.361Broadway. New Yor

supply for a year. All druggists sell them.

Average number of clear days, 17;

on!y) was 0.03 inches on 12, 1901

partly cloudy, 8; cloudy, 5

from the NW.

wind is 10 miles.

tion recorded in any 24 consecutive

hours was 1 60 inches on 12-13, 1889.

The lowest was 6° on 29, 1895

Average for month 0 37 inches.

coming menth.

Mean or normal 500

with an average of 54°

with an average of 462

of an inch or more 4

was 2 12 inches in 1889.

was 0.00 inches in 1895.

NOTE: "T" indicates trace of precipitation; "-" below zero; "FC" partly cloudy.

JOHN J. McLEAN, Observer Weather Bureau.

THE VALENTINE DEMOCRAT

Tear

Mean 79 51 65

Mutual companies pay lesses in full. I. M. RICE, Agent.

Every man owes it to himself and his family to master a trade or profession. Read the display advertisement of the six Morse Schools of Telegraphy, in this issue and learn how easily a young man or lady may learn telegraphy and be assured a position.

TOWN LOTS THAT ARE SURE TO GROW.

A legitimate and Certain Get Rich Quick' Proposition.

SHOSHONI

The new Wyoming town that is now being established by the Pioneer Site company is deservedly attracting general attention. Located in Fremont county, Wyoming in the famous Wind River country on the line of the Wyoming and North-western Ry., now under construction, and within two miles of the east line of the great Wind River (or Shoshone) Indian reservation, comprising 1,400,000 acres of land, which will be opened for settlement June 1st, 1906, the town cannot help but take a prominent position among the cities of Wyoming.

The tributary county is good and will be settled speedily.

The general situation of the town is most auspicious, assuring to investors, or those locating in any line of business large returns.

Opportunities of this kind are rare and "those who know" are rapidly taking advantage of this

Lots in the new town will be offered for sale during session of the

WYOMING STATE FAIR, at Douglas, Wyoming, October 3, 4, 5 and 6, 1905.

Mr. Whitney, General Townsite Agent of the Pioneer Townsite Co., will be at Douglas during the above period with maps, prices and all information concerning the new 354 town.

\$33 to the Pacific Coast from Chicago. Correspondingly Low Rates from other Points.

Via the Chicago, Union Pacific & North-western Line daily, Sept. 15 to Oct. 31, to San Francisco, Los Angeles, Portland, Seattle and Tacoma and other Pacific Coast points. Very Low rates to Helena, Butte, Spokane, Odgen and Salt Lake City. Daily and personally conducted excursions in Pullman tourist sleeping cars to San Francisco, Los Angeles and Portland, through without change. Double berth only \$7.00 from Chicago and \$5.75 from Omaha. Choice of routes. For rates, tickets, etc., apply to agents Chicago & North-western Ry. 357

Rices writes insurance.

LEGAL NOTICES

Notice to Non-Resident Defendant.

Fred E. Bovee, non-resident defendant, will take notice that on the 19th day of September, 1905, Grace Bovee filed her petition in the district court of Cherry county, Nebraska, against Fred E. Bovee, the object and prayer of which are to obtain a divorce from the bonds of matrimony on the grounds of extreme cruelty and fai'ure on the part of the defendant to support and maintain plaintiff. You are required to answer this petition on or before Monday, November 6, 1905, or the petition filed against you, in the office of the Clerk of the District Court of Cherry county, Nebraskh, will be taken as GRACE BOVEE, By Walcott & Morrissey, her attorneys.

Notice to Creditors.

THE STATE OF NEBRASKA | SS In the County CHERRY COUNTY, In the matter of the estate of Fred Donofsky,

To the creditors of said estate You are hereby notified, That I will sit at the County Court Room in Valentine in said County, on the 14th day of October, 1905, at 10 o'clock a. m to receive and examine all claims against said estate with a view to their adjustment and allowance. The time limited for the presentation of claims against said estate is the 14th day of October, A D 1905, and the time limited for payment of debts is one year from said 1st

day of July, 1905 Witness my hand and the seal of said County Court this 14th day of September 1905, W. R. TOWNE, County Judge

Land Office, Valentine, Nebraska, September 22, 1905. Notice is hereby given that the following named settler has filed notice of her intention to make final proof in support of her claim, and that said proof will be made before the Register and Receiver at Valentine, Nebraska, on No-

Dora May Rice. formerly Dora May Davis, H. E. 14,916 for the 8½ NE%, Sec. 8, and W½ NW% Sec. 9, Tp. 29n, She names the following witnesses to prove her continuous residence upon and cultivation of said land, viz: Neil Hanna, Bernie Tinkham, Frea Cumbow of Woodlake, and Charles Peddicord of Simeon.

J. C. PETTIJOHN Register.

Order of Hearing and Notice of Probate of Will.

In the County Court of Cherry County, Ne-STATE OF NEBRASKA.

COUNTY OF CHERRY. To the heirs and to all persons interested in the estate of Hiram McNamee, deceased: On reading the petition of kohert McNamee praying that the instrument fied in this Court on the 15th day of September, 1905, and purporting to be the last will and testament of the said deceased, may be proved and allowed, and recorded as the last will and testament of Hiram McNamee deceased; that said instrument be admitted to granted to Susan Mc Namee as executrix It is hereby ordered that you and all persons interested in sald matter, may, and do appear at the county court to be held in and for said county on the 7th day of October, A.D. 1905, at 10 o'clock a, m., to show cause, if any there be, why the prayer of the petitioner should not be granted and that notice of the pendency of said petition and that the hearing thereof be given to all persons interested in said matter by publishing a copy of this order in the Valentine Democrat a weekly newspaper printed in said county, for three successive weeks prior to said day of hearing.

Witness my hand and the seal of said court this 15th day of September, A D. 1905, W. R. TOWNE, 36 3 County Judge.

Order of Hearing on Petition for Appointment of Administrator. In the County Court of Cherry County Neb-

COUNTY OF CHERRY To the heirs and to all persons interested in the estate of Hezekiah K. Brown, deceased: On reading the petition of Marie Brown praying that the administration of said estate be granted to Charles H. Cornell, as adminis

It is hereby ordered that you, and all persons interested in said matter, may, and do, appear at the County Court to be beld in and for said county, on the 21st day of Octobber, A.D. 1905 at 10 o'clock a. m., to show cause, if any there be why the prayer of the petitioner should not be granted, and that notice of the pendency of said petition and that the hearing thereof be given to all persons interested in said matter by publisha copy of this order in the Valentine Democrat a weekly newspaper printed in said county, for 3 successive weeks prior to said day of hearing.

Witness my hand and the seal of said
SEAL court this 19th day September, A. D. 1905
W. R. TOWNE,

38 3

THE Only Double Track

and Chicago. Direct line to St Paul-Minneap-

Direct line to Black Hills. Apply to nearest agent for rates maps and time cards.

TIME TABLE Great Northern Line at O'neill, Nebr.

Going East. Going West. Leaves 10:10 a. m. Arrives 9:50 p. m. Passenger, daily except Sunday. Connections with Elkhorn trains east and west-bound from all points west of O'Neill. Shortest route to Sloux City and beyond. Through connections for Sioux Falls, Minne spolis, St. Paul and all points north and west. Buy local ti kets to O'Neill.

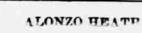
> FRED ROGERS, G, P. A. Rionx City Jowa

MILL PRICES FOR FEED.

Per Cwt. Per Ton. Bran, sacked....\$ 85 \$16 00 Shorts, sacked 18 00 Screenings, sacked 11 00 Chop Feed, sacked 50 20 00 Corn, sacked 17 00 Chop Corn, sacked 95 18 00 Oats, sacked 25 00

Rates to Nebraska City, Neb.

Via the North-western Line. Excursion tickets will be sold Oct. 16, 17, 18 and 19, limited to return until Oct. 21, inclusive, on account I. O. O. F. Grand Lodge, etc. Apply to agents Chicago & North-western





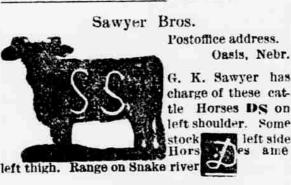
Garner Brothers. Cody, Nebr. Anywhere on cat-Horses on left shoulder. Range- North

F. T. Brackett

Riege, Nebr. Brand Registered Brand right side Horses same or right shoulder Range, Niobrara miles south of

> J. W. Stetter, Valentine, Nebr. Other brands: I Y Horses branded:

left shoulder; [-O left thigh. Range on Boardman, Gordon, Snake and Sand Creek.



Roan Brothers Woodlake Neb RB in left ear

Nebraska Land and Feeding Co. Bartlett Richards Pres Will G Comstock, V. P. Chas C Jamison Sec&Treas Cattle branded on any part of animal;



Range Gordon on the F.E. & M. V., R. R. and B, & M. R. R. in Northwestern Address, BARTLETT RICHARDS Ellsworth, Nebraska.

R M Faddis & Co. Postoffice address-Valentine or Kennedy.




n right thigh or shoulder,

WILLIAM BEAMER



Horses branded n left houlder. Range—6 miles south of Irwin. P. H. Young. Simeon, Nebr.

Gordon, Nebr.



Range on Gordox Creek north of Simeon, Sandy Williams.

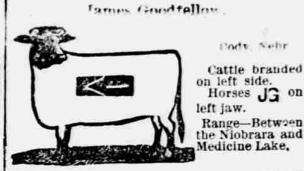




A. Benson. Address - Arabia Nebraska. Range-North of Nioprara river.

I have buyer for Nebraska farms. If you want to sell, list with me or write for particulars.

HORACE GRANT, 382 | Heist Bldg. Kansas City, Mo.




Range-Between e Niobrara and edicine Lake, N. S. Rowley

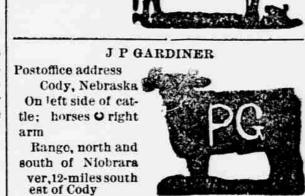
Cody Nebr




N on left jaw of horses Chi Psi Cattle Co. Edward Lewis, foreman.



C. W. Bennett Simeon Neb also same as cut Range between Gordon and Snake creeks and on the Niobrara river



George Heyne Cody, Neb Brand registered Horses branded on eft shoulder Ranga north and south of Cutcomb Lake in Cherry Co



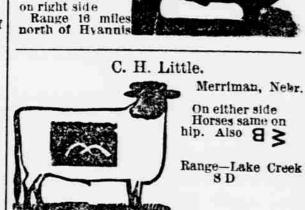
on left side. Horses branded SOS on left hip. Some cattle branded AW bar connected on both sides and

SWEENEY BROS. Postoffice address King, Ne Cattle branded as or cut; horses branded same as cattle except reversed S. Range—Stever and Stephenson


\$300 reward will be paid to any person for in-formation leading to the arrest and conviction of any person or persons stealing cattle with the

D. A. Hancock Marshall, Mo. or Simeon, Nebraska Cattle branded on aiso 16 on left side with = on left hip of some cattle; also S46 on right side. Horse brand, rake and 16

Z on left jaw Dewey Lake. Range on Niobrara River, east of Fort Niobrara; all in Cherry County, Nebraska. A T DAVIS Postoffice address Hyannis, Neb On right side also cattle




G.H. Seager. Postoffice address Cody, Neoraska cut on left side, hip зате Range, Snake Creek



G W BEAMER


Gordon, Nebr. Cattle branded on left side a. i. cut, 6-inch box and 24-inch circle Brand registered

der. 3% inche circle, 1-in box. Registered 876. Range-6 miles south Irwin on Niobrara river.



FRANK MOGLE Postoffice address Cody, Nebraska n either side cattle erdmark-left ear lipped and right ear plit;herses b anded ame on left shoulder Range on Niob ara

D. Stinard. Valentine, Nebr. State Brand reg-Cattle and horses branded same as cut on left hip. Range-2 miles east of Ft, Nio brara,



Metzger Bros.,



A Reward of \$250 will be paid to any arson for information leading to the arrest and final conviction of any person or persons stealing catlle with above brand.

Jos. Bristol


Range on Niobrara river four miles east of Ft. Niobrara. Horses and cattle branded NB connected on left hip or side as

Valentine, Nebr.

Pullman, Nebr


H A BUCK stoffice address Hyannis, Neb Branded on left side Range eighteen miles orth of Eyannis

J. A. YARYAN

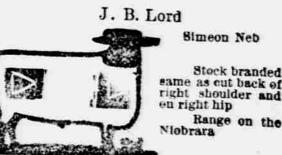



J.F. Swain. Sparks, Nebr. Cattle branded on ft side as shown n cut. Range-South of Sparks on Nio brara river,






W. E. Haley Valentine Neb Brand registered Range in Sharps Ranch and German precincts 6 miles south of Kilgore







Range between the Gordon and south of the Niebrara river

69

Cattle branded as shown in cut on left side, loin or