Date .	TEMPERATURE. Degrees Pahrenhell.)			RECIPITATION.	CHARACTER OF DAY	Me
	Max.	Min.	Mean.	(In the	CHA	18 18
2	82 79	643 5K	6		lear	Me
3	94	61	78	.0	Clear	Ab
4	90	65	78		Clear	0.000 ATAM
5	80	60	70		PC	Ab
i	83 93	60 55	72	.0	rC.	_
	87	60	74	Ť	Clear	1
	93	57	75	.0	Clear	Tot
	97	64	80	11.75623411	PC	Gre
	81	64	72	.01	PC	
	72	62	67	.07	Cidy	Sno
	80	63	72	.0	PC	
	86	55	70		Clear	į.
	91	58	74	.0	Clear	188
	69	57	63	.0	PC	185
	78	61	70		PC	185
	75	55	65	.01	PC	100
	84	52	68	.0	Clear	! —
	92	58	75	.0	Clear	
	. 1	51	68	.0	PC	
:::	95 95	53 60	74	.0	Clear	Pre
	79	56	68	.0	PC Clear	
	84	58	72	.0	PC	
	93	63	78	.03	Clear	
	95	58	76	.0	Clear	-
	99	62	80	.0	Clear	
	89	84	66	.0	Clear	
	79	60	67	.06	PC	Nu
	98	57	78	.02	Clear	

ATMO HERIC PRESSURE. (Reduced to sea level; inches and hundredths.) Lowest 29.67, date 15th an 29 94; highest 30 18, date 25th. TEMPERATURE,

Lowest 512, date 21th Highest 992, date 28ht. Least daily range 10, date 12th. eatest daily range 42, date 22. Mean for this month in

1898 729 1901 739 1902 690 1893 70° 1896 71° 1899 72° 1894 750 1897 690 1900 750 1903 700 891 690 ean for this month for 17 years 710

solute maximum for this month for 17 years 1030 solute Minimum for this month for 17 years 360

PRECIPITATION.

tal this month 0 85; snowfall 0.0, eatest precipitation in 24 hours .64, date 1 ow on the ground at the end of the month 0.

Total precipitation this month in 1892 4.42 1895 .48 1898 3.62 1901 2.49 1904 3.08 1893 1.20 1896 .77 1899 2.69 1902 2.93 1894 .33 1897 2.09 1900 4.67 1903 4.21

WIND.

evailing direction NW; total movement 6000 miles; average hourly velocity 8; maximum velocity (for five minutes) 44 miles per hour from NW on the 31st,

WEATHER.

mber of clear days 16 partly cloudy 15; cloudy 0; on which .01 inch, or more, of precipitation occurred 8.

coming menth.

Mean or normal 620

with an average of 70°

with an average of 589

of an inch or more 6

was 4 06 inches in 1901.

was 0 08 inches in 1893.

only) was 0.09 inches.

wind is 11 miles.

Weather Data.

from the Weather Bureau records at

show the conditions that have pre-

vailed, during the month in question,

for the above period of years, but

must not be construed as a forecast

of the weather conditions for the

September.

The warmest month was that of 1897

The coldest month was that of 1902

The highest was 1020 on 9th, 1904

PRECIPITATION.

Average number of days with .01

The greatest monthly precipitation

The least monthly precipitation

The greatest amount of precipita-

tion recorded in any 24 consecutive

The greatest amount of snowfall

recorded in any 24 consecutive hours

(record extending to winter of 1884-85

CLOUDS AMD WEATHER

Average number of clear days, 13

WIND.

The prevailing winds have been

The average hourly velocity of the

The highest velocity of the wind

JOHN J. WILFAN.

Observer Weather Bureau.

was miles48 from the N on 3, 1889

An Opportunity

in this locality to sell

the WHEELER &

WILSON Sewing

We can offer ex-

ceptional induce-

ments to someone

who commands a

horse and wagon and

can devote his time

to advancing the

sales of our product.

find our proposition

a money-maker, ca-

pable of development

into a permanent

and profitable

WRITE AT ONCE

Wheeler & Wilson Mfg. Co.

72 and 74 Wabash Ave.

CHICAGO

For Sale-Good 6 room house

and lot on Hall street, good stable.

business.

Inquire at this office.

Energetic men

Machine.

We want a man

hours was 1.37 inches on 6, 1901.

partly cloudy, 10; cloudy, 7.

The lowest was 21° on 25, 1893

Average for month 1.10 inches.

NOTE: "T" indicates trace of precipitation; "-" below zero; "FC" partly cloudy. JOHN J. McLean, Observer Weather Bureau.

THE VALENTINE DEMOGRAT

Mutual companies pay lesses in full. No discount I. M. RICE, Agent.

Every man owes it to himself and his family to master a trade or profession. Read the display advertisement of the six Morse Schools of Telegraphy, in this issue and learn how easily a young man or lady may learn telegraphy and be assured a position.

TOWN LOTS THAT ARE SURE TO GROW.

A legitimate and Certain Get Rich Quick' Proposition.

SHOSHONI

The new Wyoming town that is now being established by the Pioneer Site company is deservedly attracting general attention. Located in Fremont county, Wyoming in the famous Wind River country on the line of the Wyoming and North-western Ry., now under construction, and within two miles of the east line of the great Wind River (or Shoshone) Indian reservation, comprising 1,400,000 acres of land, which will be opened for settlement June 1st, 1906, the town cannot help but take a prominent position among the cities of Wyoming.

The tributary county is good and will be settled speedily.

The general situation of the town is most auspicious, assuring to investors, or those locating in any line of business large returns.

Opportunities of this kind are rare and "those who know" are rapidly taking advantage of this

Lots in the new town will be offered for sale during session of the W YOMING STATE FAIR,

at Douglas, Wyoming, October 3, 4, 5 and 6, 1905.

Mr. Whitney, General Townsite Agent of the Pioneer Townsite Co., will be at Douglas during the above period with maps, prices and all information concerning the new town.

\$33 to the Pacific Coast from Chicago. Correspondingly Low Rates from other Points.

Via the Chicago, Union Pacific & North-western Line daily, Sept. 15 to Oct. 31, to San Francisco, Los Angeles, Portland, Seattle and Tacoma and other Pacific Coast points. Very Low rates to Helena, Butte, Spokane, Odgen and Salt Lake City. Daily and personally conducted excursions in Pullman tourist sleeping cars to San Francisco, Los Angeles and Portland, through without change. Double berth only \$7.00 from Chicago and \$5.75 from Omaha. Choice of routes. For rates, tickets, etc., apply to agents Chicago & North-western Ry. 357

Rices writes insurance.

CHERRY COUNTY. In the matter of the estate of Robert T. Smart

day of February 1905, this 5th day of August, A. D. 1905. SEAL W. R TOWNE, County Judge.

Only

Railroad between Missouri River and Chicago.

Direct line to Black Hills. Apply to nearest agent for rates maps and time cards.

TIME TABLE Great Northern Line at O'neill, Nebr.

Going East, Leaves 10:10 a. m. Arrives 9:50 p. m. Passenger, daily except Sunday. Connections with Elkhorn trains east and The following data, covering a perwest-bound from all points west of O'Neill. Shortest route to Sioux City and beyond, iod of 15 years, have been complied Through connections for Sioux Falls, Minnespolis, St. Paul and all points north and west, Valentine, Nebr. They are issued to Buy local ti kets to O'Neill.

> FRED ROGERS, G. P. A. Sioux City Jowa

MILL PRICES FOR FEED.

Per C	Per Ton.	
Bran, sacked \$	85	\$16 00
Shorts, sacked	95	18 00
Screenings, sacked	60	11 00
Chop Feed, sacked1	50	20 00
Corn, sacked	90	17 00
Chop Corn, sacked	95	18 00
Oats, sacked 1	40	25 00

I have buyer for Nebraska farms. If you want to sell, list with me or write for particulars.

Heist Bldg. Kansas City, Mo.

> R·I·P·A·N·S Tabules Doctors find A good prescription For mankind

supply for a year. All druggists sell them.

Low Rates to Richmond, Va.

306

Low Rates to Chattanooga

Very Low Excursion Rates to Philadelphia, Pa.,

Low Excursion Eates to San

Via the North-Western Line. Exern R'y.

LEGAL NOTICES.

Notice to Creditors.

THE STATE OF NEBRASKA | 68 In the County

To the Creditors of said Estate: You are hereby notified, That I will sit at the Cornty Court Room in Valentine in said county on the 16th day of September, 1905. at 16 o'clock a. m. to receive and examine all claims against said estate, with a view to their adjustment and allowance. The time limited for the presentation of claims against said estate is the 16th day of September, A.D. 1905 and the time limited for payment of debts is one year from said 20th Witness my hand and seal of said county court

THE

Double Track

Direct line to St Paul-Minneap-

Per Cwt.		Per Ton.	
Bran, sacked \$	85	\$16 00	
Shorts, sacked	95	18 00	
Screenings, sacked	60	11 00	
Chop Feed, sacked1	50	20 00	
Corn, sacked	90	17 00	
Chop Corn, sacked	95	18 00	
Oats, sacked 1	40	25 00	

HORACE GRANT.

The 5-cent package s enough for usual occassions. The family bottle (60 cents) contains a

Via the North-western Line. Excursion tickets will be sold Sep. 8 to 11, inclusive, with favorable return limits, on account of Farmers' National Congress. Apply to agents Chicago & Northwestern R'y.

Tennessee.,

Via the North-western Line. Excursion tickets will be sold Sept. 14, 15 and 16, with favorable return limits, on account of Anniversary of Battle of Chicamuga. Apply to agents Chicago & Northwestern

Via the Northewestern Line. Excursion tickets will be sold Sept. 14, 15 and 16, with favorable return limits, on account of Sovereign Grand Lodge I. O. O. F. Apply to agents Chicago & North-western R'y.


land, Tacoma, Seattle, etc.,


cursion tickets will be sold from all stations to Portland, Tacoma and Seattle daily and to California points August 29, 30 and 31, Sep. 1, 2, 3, 4, 5, 12, 13, 14, 26, 27 and 28 with favorable return limits, on account of various meetings. Two fast trains to the Pacific Coast daily. The Overland Limited (electric lighted throughout), less than three days en route. Another fast train is "The California Express" with drawing room and tourist sleeping cars. For rates, tickets, etc., apply to agents Chicago & North-West-

ALONZO HEATH




Garner Brothers. Cody, Nebr. Anywhere on cat-Horses on left shoulder. Range- North





Boardman, Gordon, Snake and Sand Creek. Sawyer Bros. Postoffice address. Oasis, Nebr.



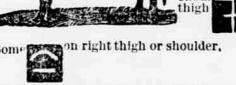



Land and Feeding Co. Nebraska Bartlett Richards Pres Will G Comstock, V. P. Chas C Jamison Sec&Treas Cattle branded on also the following brands:




R. in Northwestern Nebraska. Address, BARTLETT RICHARDS Ellsworth, Nebraska.









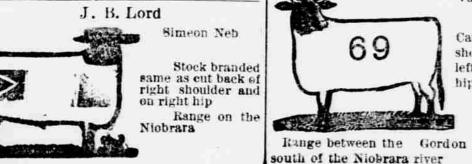







C. P. Jordan. same as cut; also CJ BE JJ on right Range on Oak and Butte creeks.
A liberal reward







N. S. Rowley Nebraska. Kennedy, Same as cut on left side and hip, and on left shoulder of horses. Also left side


ng peg (either side up) ou left side or hip. F on left jaw and left shoulder of horses. on left hip of horses. N on left jaw of horses

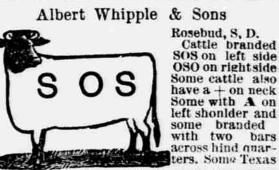
Chi Psi Cattle Co. Edward Lewis, foreman. Wood Lake, Nebr. Cattle branded a in cut on right side. Range; 6 miles east of Simeon on Cronin ran ch.

C. W. Bennett

Simeon Neb Stock branded with 7 on left hip dso same as cut Range between Gordon and Snake creeks and on the Niobrara river

J P GARDINER Postoffice address Cody, Nebraska On left side of cattle: horses O right Range, north and south of Niobrara ver,12-miles south est of Cody





Horses branded SOS on left hip. Some cattle branded AW bar connected on both sides and left hip of horses.

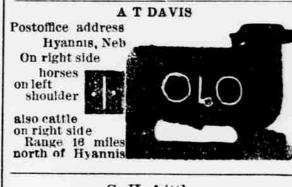
SWEENEY BROS. cut; horses branded same as cattle except reversed S. See block and Stephenson

\$300 reward will be paid to any person for information leading to the arrest and conviction of any person or persons stealing cattle with tie above brand

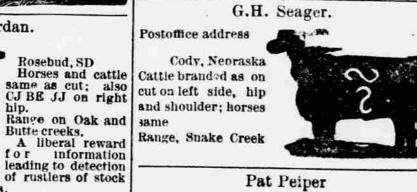
D. A. Hancock


Marshall, Mo. or Simeon, Nebraska Cattle branded on ft side as on cut; on left hip of some cattle; also S46 on right side. Horse brand, rake and 16 on left shoulder or Z on left jaw

Dewey Lake. Range on Niobrara River, east of Fort Niobrara; all in Cherry County, Nebraska













and




Irwin on Niobrara river.

G. W. McFarland Valentine, Nebr Cattle branded as in cut on left side. Old stock 2Y Range:-four niles east of Fort Niobrara, north and south of Berry bridge the



FRANK MOGLE Postoffice address Cody, Nebraska On either side cattle herdmark-left ear elipped and right ear split; herses D anded same on left shoulder Range on Niob ara and Medicine Canyon





Metzger Bros.,

King Neb Cherry Co Branded on left ide and thigh. Earmark, square Horses have ame brand on eft thigh. Range on Gor

A Reward of \$250 will be paid to any nrson for information leading to the arrest and final conviction of any person or persons steal-ing cattle with above brand.

> Jos. Bristol Valentine, Nebr.

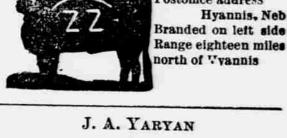


Range on Nio-brara river four miles east of Ft. Niobrara. Horses and cattle branded AB connected on left hip or side as


office address

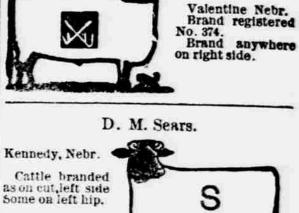
Hyannis, Neb

H A BUCK




Cattle branded JY on right side Horses branded JY on right shoulder Reasonable reward for any information leading to the re-covery of cattle strayed from my





Horses same on left shoulder, Range - Square Lake, W. E. Haley Valentine Neb Brand registered



precincts 6 miles south of Kilgore

Range in Sharps Ranch and German

