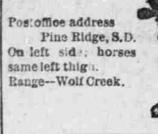


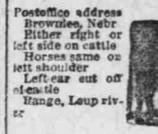




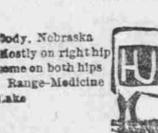
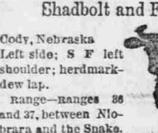

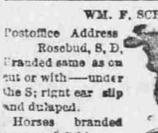

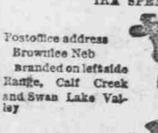
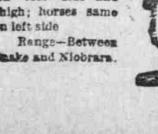
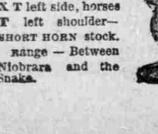
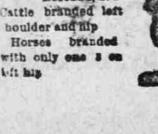

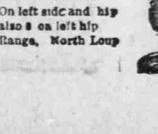



<p>W. D. McGAA, Creston, S. D.</p>  <p>Left or either side of cattle also V left side of neck. Swallow fork right ear, under left right ear rubbed off; on derbit left ear. Some on left jaw and some wattle left jaw. Other brands left side or any part of animal.</p> <p>Postoffice address: Pine Ridge, S. D. On left side; horses same left thigh. Range—Wolf Creek.</p>	<p>MARTIN RED BEAR.</p>  <p>Postoffice address: Pine Ridge, S. D. On left side; horses same left thigh. Range—Wolf Creek.</p>	<p>HORACE WALLINGFORD</p>  <p>Postoffice address: Chesterfield, Neb. Cattle branded on left side and hip; horses same on left side and hip. Range—Wolf Creek.</p>	<p>GEORGE FITE</p>  <p>Postoffice address: Bonesteel, S. D. Some A B E left side and left hip. Horses on left hip, some same on left shoulder. No horses sold unless they are inverted. Range—Wolf Creek.</p>	<p>JOHN H HARRAN.</p>  <p>Postoffice address: Brownlee, Neb. Same as on cut. Also A and B. Horses on left shoulder. Range—Goose Creek and North Loup.</p>	<p>CHARLES H FAULHABER</p>  <p>Postoffice address: Brownlee, Neb. Either right or left side on cattle. Horses same on left shoulder. Left ear cut off. Range, Loup river.</p>
<p>HERBERT O. BISONETTE, MANAGER.</p>  <p>Postoffice address: Pine Ridge, S. D. Cattle branded as on cut; HOB on left side; some on left side; some on right side. Range—Seven miles north-east of Pine Ridge, in Shannon Co.</p>	<p>A THOMPSON</p>  <p>Postoffice address: Simeon, Neb. Stock branded same as cut behind left shoulder. Range on the Schlegle.</p>	<p>S H and A B MCALVEY</p>  <p>Postoffice address: Kennedy, Neb. Cattle branded as on cut; horses same on left shoulder. Name on Square Lake.</p>	<p>M. L. WALKER</p>  <p>Postoffice address: Simeon, Neb. Cattle branded on right side; horses same on left shoulder. Range, summer on Snake river, 4 miles from mouth winter, 4 miles south of Simeon.</p>	<p>L. K. BELDING</p>  <p>Postoffice address: Brownlee, Neb. On right side or hip. On left side or hip; or on left hip. Range, Calif Creek.</p>	<p>HENRY FAULHABER</p>  <p>Postoffice address: Brownlee, Neb. Cattle on left side. Horses same on left shoulder. Range, Loup river.</p>
<p>JOHN GHOST BEAR, MANAGER</p>  <p>Postoffice address: Pine Ridge, S. D. Cattle branded B C on left hip of cattle as on cut; some branded on left side; also on left side; horses same on left shoulder. Range—Wounded Knee and Wapakpau-wai Lake, Shannon Co.</p>	<p>W. G. CARSON</p>  <p>Postoffice address: Simeon, Neb. Stock branded as on cut; horses same on left shoulder. Range, headwaters of the Schlegle.</p>	<p>G. W. KIMM</p>  <p>Postoffice address: Kennedy, Neb. Cattle branded as on cut or on hip; horses same. Some on left side and bar on hip. Range, Lone Tree Valley.</p>	<p>C. W. BENNETT</p>  <p>Postoffice address: Simeon, Neb. Stock branded with 7 on left hip also same as cut. Range, between Gordon and Snake creeks and on the Niobrara river.</p>	<p>J. B. and E. T. SMITH</p>  <p>Postoffice address: Brownlee, Neb. Cattle and horses on left side; also horses on right side. Range, Goose Creek.</p>	<p>DAVID STEADMAN</p>  <p>Postoffice address: Pass, Neb. Cattle on left side. Has stamp of cattle branded on right side. Horses on left shoulder. Range, Loup river.</p>
<p>L. C. Peyton.</p>  <p>Lavaca, Nebraska. On left side. Range—Pole Creek. SHORT HORN BULLS for sale.</p>	<p>D. M. SEARS</p>  <p>Postoffice address: Kennedy, Neb. Cattle branded as on cut; left side; some on left hip; horses same on left shoulder. Range, — Square Lake.</p>	<p>FLOYD KIMM</p>  <p>Postoffice address: Kennedy, Neb. Cattle branded on left hip or side of both. Horses with N on left shoulder, range near Lake, Gordon and North Loup.</p>	<p>J. W. BURLEIGH</p>  <p>Postoffice address: Simeon, Neb. Cattle and horses branded same as on cut on left side. Range between Gordon and Snake creeks and on the Niobrara river.</p>	<p>E. R. VANDEGRIFT</p>  <p>Postoffice address: Brownlee, Neb. Same as on cut. Range—between Goose Creek and North Loup.</p>	<p>JOHN CHALOUZ</p>  <p>Postoffice address: Brownlee, Neb. Cattle and horses on right side. Range, Big Creek.</p>
<p>Geo. H. Hill.</p>  <p>Gallop, Nebraska. On left side. Range—10 miles south of Merriman.</p>	<p>MORGAREIDGE and SON</p>  <p>Postoffice address: Simeon, Neb. Cattle branded as on cut; or L or V D on left hip with hole in right ear when under 2 yrs old; horses same as cut and L. Range—Gordon Creek and Niobrara river.</p>	<p>N. S. ROWLEY</p>  <p>Postoffice address: Kennedy, Neb. Cattle branded on left side and hip; horses on left side and hip. Range, between Big Bend and the Springs.</p>	<p>JOHN B. LORD</p>  <p>Postoffice address: Simeon, Neb. Stock branded same as cut back of right shoulder and on right hip. Range, on the Niobrara.</p>	<p>J. M. HANNA</p>  <p>Postoffice address: Seneca, Neb. Branded as on cut; some on right hip. Range—Calif Creek Valley in Cherokee county.</p>	<p>D. E. PERKINS</p>  <p>Postoffice address: Halsey, Neb. On left hip. Range, Loup River.</p>
<p>P. W. Pruden.</p>  <p>Merriman, Neb. Some branded same as cut on both sides. Range—North-east of Merriman.</p>	<p>ALBERT WHIPPLE</p>  <p>Postoffice address: Rosebud, S. D. Branded on left side; some SOS. Horses on either shoulder. Some are branded on either shoulder thus.</p>	<p>N. Y. & BACHELOR</p>  <p>Postoffice address: Valentine, Neb. Cattle branded same as on cut; some on left side and hip; horses same on left shoulder. Range, Gordon and Borden; Horse range, Steer Creek, between the Niobrara and Snake.</p>	<p>REUBEN QUICK BEAR</p>  <p>Postoffice address: Rosebud, S. D. Cattle branded same as on cut or on hip. Ranch on Black Pipe Creek.</p>	<p>E. E. ORR.</p>  <p>Postoffice address: Newton, Neb. Cattle branded anywhere on left side; horses on left shoulder. Range, between north prong and North Loup and Gordon Creek.</p>	<p>TALBOT & GALLOP</p>  <p>Postoffice address: Seneca, Neb. Cattle branded on left side. Horses branded on left shoulder. Range between Middle Loup and Dismal.</p>
<p>Geo. L. Coleman.</p>  <p>Cody, Nebraska. On left side; horses on left shoulder. Range—Ten miles west of Snake river Falls.</p>	<p>FRANK ROTHLEUTNER</p>  <p>Postoffice address: Kilgore, Neb. Cattle branded on either side as on cut, same on hip. Range—Some on left side.</p>	<p>D. L. McLANE</p>  <p>Postoffice address: Rosebud, S. D. Cattle branded as on cut on left side and hip; horses branded as on cut on left side and hip. Range—mouth of Cottonwood.</p>	<p>TODD SMITH</p>  <p>Postoffice address: Rosebud, S. D. Cattle branded same as cut and Dismal. Horses branded the same. Ranch on White Thunder Creek.</p>	<p>JOSEPH KENNEDY.</p>  <p>Postoffice address: Brownlee, Neb. Cattle and horses branded on left side or hip. Range, North Loup.</p>	<p>GEORGE GRAY</p>  <p>Postoffice address: The Lord, Neb. On left hip. Dr AS on right hip or side. Range, Loup and Dismal.</p>