PAGE FOUR



PAGE TWO

Apple Crop is Almost Failure Alvo Department

m21-Stad

measure.

Baruch Golding and Robert Hunter of Plattsmouth were visiting with their friends in Alvo on Wednesday patrons of District No. 102 will be of last week for a short time.

completed the planting of the old the purpose of voting \$18,000 for ground last week, turned under some eight acres of good clover which he excess of the levy, and for such other tured from Peru, where he made a is putting to corn. The Nebraska Boiler Makers of fore the meeting.

Lincoln were over a game with the Alvo team, on Sunday, yesterday, and while we are certain that the Alvo team will win the game.

A crowd of young people of the Elmwood schools stopped in Alvo for a short time last Wednesday while on the way to Lenoma Beach where they were going to picnic.

John B. Skinner was over to Omathe farmers, taking most every time a mixed load to the market.

attendance at the Memorial services which were held at the church in that city.

lightful day.

Uncle Joe Armstrong was constructing a hog house for S. C. Boyles in order that he could better care for the little pigs which have promises that they will bring an abundance of revenue

The Rock Island railway last week had electric lights installed at the passenger station, and which will make it a great convenience for the traveling public, and also do away with the necessity of keeping of a lot of coal oil lamps to work by in the ing.

Miss Dorothea Coatman and Alice Cook, were over to Elmwood at the graduating exercises where they went to be present at the graduation of Miss Ethel Coatman who was finishing the course of the high school at Elmwood. They also attended the baccalaureate sermon as well.

T. M. McKinnon having gotten al his old ground in corn, and having some dozen acres of very heavy sweet clover, which he desired to put in corn, had R. M. Coatman out with the tractor and gang of ploys, breaking and turning the growth and will also put this into corn as well.

During the past week Oris Fore

Official Notice School Patrons held at the school house in Alvo, at

George Scheesley after having eight p. m., on June 11th, 1928, for general school purposes, which is in purposes that may legally come be- close examination of his orchard and

H. L. BORNEMEIER, ple crop between Brownville and Ne-Secretary of School braska City will be less than 10 per Board District No. 102. cent of a normal crop. In his orchard and a good one adjoining him the

VETOES MCNARY-HAUGEN BILL Out of 2,000 bearing trees in his orchard he says that there are less

than 100 that he will continue to From Thursday's Daily-President Coolidge this morning spray, his orchard of 65 acres has already been sprayed twice. The ha for a number of times during ran the total of his vetoes of the first spraying which showed the tips the past week, trucking stock for measures passed by congress at this of the red buds on the apple blossession, to a total of twelve, the fa- soms, looked about 50 per cent. The mixed load to the market. John Banning and wife were over mous McNary-Haugen farm relief second spraying, which is known as the calyx spraying showed fully onevisited with friends and also were in ceived the veto and was returned to the apples are setting on it shows congress with the disapproval of the almost a total failure.

thich were held at the church in the congress with the disapproval of the annost a total related. In the Peru neighborhood the pears that city. The Bible class of which Mrs. Cast at the time of the passage of the The Stamen Winesaps, the Red Wine-John Murtey is the teacher were en- bill, as the President has shown his sap, the Virginia Beauty, the King er McKinnon, on Tuesday of last opposition to the proposed measure David, and New York Greenings and week, and where all had a most de- at the prior session of congress when the Grimes Golden are a complete he vetoed the first farm relief

It was found on close examination by Mr. Lord that out of 400 Jonathans he has possibly thirty trees that will have a few apples. Out of 500 Ganos he will have fifty trees

with a few, where with an ordinary crop the orchard would produce 20. 000 bushels. Contrary to predictions from Shu-

were killed and the late ones would be a fair crop, Mr. Lord says that upon close investigation he has discovered that the early apples, such as Duchess and Wealthy, in the Peru neighborhood are almost a complete erop. In his orchard, mowever, out

FLOWER CLUB MEETS

The beautiful country home of

in This Section State of Nebraska has determined NW14 of the SW14 of Section 2, southwesterly parallel to and 100 of the E14 of the SE14 of the SW14 of the SW14 of Section 2, southwesterly parallel to and 100 of the E14 of the SE14 of the SW14 of the SW14 of the SW14 of Section 2, southwesterly parallel to and 100 of the E14 of the SE14 of the SW14 of the SW14 of Section 2, southwesterly parallel to and 100 of the E14 of the SE14 of the SW14 of the SW14 of Section 2, southwesterly parallel to and 100 of the E14 of the SE14 of the SW14 of the SW14 of Section 2, southwesterly parallel to and 100 of the E14 of the SE14 of the SW14 of the SW14 of Section 2, southwesterly parallel to and 100 of the E14 of the SE14 of the SW14 of the SW14 of the SW14 of Section 2, southwesterly parallel to and 100 of the E14 of the SE14 of the SW14 of the SW14 of the SW14 of Section 2, southwesterly parallel to and 100 of the E14 of the SE14 of the SW14 of the SW14 of the SW14 of Section 2, southwesterly parallel to and 100 of the SW14 of the SW within the boundaries, hereinafter to the northwest corner of the NE% said railroad to a point 1040 feet thence south to the southwest cordescribed, that certain improvements of the SW14 of Section 2, Township north and 435 feet east of the south- ner of the E1/2 of the SE1/4 of the The annual school meeting of the Lord Says Little Fruit Between be made in the water course to which 12, Range 9, thence east to the east west corner of Section 1, Township SW 1/4 of Section 29. Township 12, such lands are adjacent and has filed line of 10th street in Ashland, Ne- 12 N., Range 9 E. of the 6th P. M., Range 9, thence west to the north-Brownville and Nebraska in the office of the County Clerk of braska, produced south, thence north thence northwesterly in a start corner of the W1/2 of the NW1/4 City-Sprayed Twice Cass county, Nebraska, a plan of to the southwest corner of Lot 7. line to the south line of the 1 -- of Section 32, Township 12, Range such improvement, together with an Block 62, Miller & Clerk Addition to way of the Schuyler branch of the 9, thence south to the southeast cor-Charles A. Lord, who has just reestimate of the cost thereof and an Ashland, thence east to the south- C. B. & Q. R. R. Co., where it inter- ner of the NW14 of the estimate of the special benefits which east corner of Lot 12, Block 62, Mil- sects the north line of the right-of- NW 1/4 of Section 32. Township 12, those of neighbors says that the apyield will not be 2 per cent of normal. district is as follows, to-wit:

PLATTSMOUTH SEMI . WEEKLY JOURNAL

NOTICE OF ELECTION

thence north along the range line to straight line to the southwest corner of the NE14 of the SW 14 of NE14 of Section 6. Township 11. the northwest corner of the SW 1/4 of Lot 11, Block 1, Parmalee's Addi- the SW 1/4 of Section 11, Township 12 Range 9, thence south to the southof the SW14 of the SW14 of Section tion, thence east on the north side of N., Range 9 East of the 6th P. M., east corner of the N1/2 of the NW14 30, Township 12, Range 9, thence the alley in Block 1, Parmalee's Ad- thence west to the southwest corner of the NW 4 of the NE 4 of Section east to the center of the SE% of the dition to the southwest corner of Lot of the NW% of the SE% of the SE% 6, Township 11, Range 9, thence SW 1/4 of Section 30, Township 12, 6, Block 4, Saline Ford, thence north of Section 10, Township 12, Range west to the center of the NW 1/4 of the Range 9, thence north to the north- to the northwest corner of Lot 6, 9, thence north to the southeast cor- NW14 of the NE14 of Section 6

of the SW 1/4 of Section 30, Township the northeast corner of Lot 3, Block tion 10, Township 12, Range 9, to the southeast corner of the W 1/2 of 12, Range 9, thence east to the south- 4. Saline Ford, thence north to the thence west to the southwest corner the W1/2 of the SW1/4 of the NE1/4 east corner of the N¹/₂ of the SW¹/₄ northwest corner of Lot 2, Block 35, of the NW¹/₄ of the SE¹/₄ of Section of Section 6, Township 11, Range 9, of Section 30, Township 12, Range 9, Stambaugh's 1st Addition, thence 10, Township 12, Range 9, thence west to the southwest corner thence north to the center of Section east to the northwest corner of Lot north to the southwest corner of the 30, Township 12, Range 9, thence 6, Block 36, Stambaugh's 1st Addi- NW14 of the NW14 of the SE14 of east to the southwest corner of the tion, thence north to the southwest Section 10. Township 12. Range 9, 9, thence north to the center of the SE¹/₄ of the SW¹/₄ of the corner of Lot 6. Block 29, Stam- thence west to the southwest corner SE¹/₄ of the NW¹/₄ of the NW¹/₄ of Section 6. NE¹/₄ of Section 30. Township 12, baugh's 1st Addition, thence east to of the NW¹/₄ Range 9, thence north to the north- the southeast corner of Lot 6, Block SE14 of Section 9, Township 12, to the southwest corner of the N14 west corner of the SE14 of the SE14 29, Stambaugh's 1st Addition, thence Range 9, thence south to the northof the SW14 of the NE14 of Section north to the northwest corner of Lot west corner of the SW14 of the SE14 10. Township 12. Range 9, thence 13, Block 9, Stambaugh's 1st Addi- of Section 9, Township 12, Range 9, ast to the northeast corner of the tion, thence east to the northeast thence east to the northeast corner the N 1/2 of the SW 1/4 of the NW 1/4

thence east to the southwest corner of Lot 21, Block 6, Stambaugh's 1st Range 9, thence east to the northof the SE14 of the NE14 of the NE14. Addition, thence north to the north- east corner of the SE14 of the SW14 hence north to the northwest cor- west corner of Lot 22, Block 6, Stam- of the SE14 of Section 9, Township ner of the E1/2 of the NE1/4 of the baugh's 1st Addition, thence east to 12, Range 9, thence south to the

sort of unofficial press agent for the day afternoon of this week, when west corner of the SE14 of the SE14 north to the northwest corner of Lot Township 12. Range 9, thence east to day afternoon of this week, when west corner of the SE 4 of the SE 4 north to the northwest corner of Lot 10 when the NW14 which election the question of the Mrs. Spangler, with the aid of her of the SE 4 of the SE 4 of Section 3, Block 6, Stambaugh's 1st Addi- the northeast corner of the NW14 formation of a drainage district to

will accrue to said lands by reason ler & Clark Addition to Ashland, way of the C. B. & Q. R. F. Co. main Eange 9, thence west to the southof improved drainage detailed as to thence northeasterly in a straight line, thence following the right-of- west corner of the N 1/2 of the NW 1/4 the various tracts of land under sep- line to the southwest corner of the way of the said Schuyler branch to of the NW % of Section 32, Township arate ownership, as shown by the N1/2 of Block 63, Miller & Clark Ad- the west line of the E1/2 of the SE1/4 12, Range 9, thence south to the records of the county in which such dition, lying west of Salt Creek, of the NE14 of the SE14 of Section southwest corner of the NW14 of lands are situated, and an estimate thence northeasterly following the 2, Township 12, Range 9 East of the Section 32, Township 12, Range 9, of the benefits which will accrue to bluff on the left bank of Salt Creek 6th P. M., thence south to the south- thence west to the northwest corner Sanitary District No. 1 of Lancaster to the southeast corner of Lot 1, cast corner of the W1/2 of the SE1/4 of the NE1/4 of the NE1/4 of the county, Nebraska, by reason of such Block 50, Miller & Clark Addition, of the SE4 of the SE4 of Section SE4 of Section 31, Township 12, improvement, together with a descrip- thence east to the southwest corner 2, Township 12, Range 9 E. of the Range 9, thence south to the center tion of the boundaries of the district of Lot 5, Block 33, Flora City, thence 6th P. M., thence southwesterly to the NE 4 of the SE 4 of Section so to be benefitted, which said de- southeast in a straight line to a point southwest corner of the E1/2 of the 31. Township 12. Range 9, thence scription of the boundaries of said 75 feet south of the northwest cor- NE% of Section 11. Township 12 N., west to the southwest corner of the ner of Lot 6, Block 2, Wortman's Range 9 East of the 6th P. M., thence N1/2 of the NE1/4 of the SE1/4 of Sec-Beginning at the northwest corner Addition, thence south to the south- southwesterly to the southeast corner tion 31. Township 12, Range 9. of the SW14 of the NW14 of the west corner of Lot 7, Block 2, Wort- of the NE14 of the SW14 of Section thence south to the southeast corner SW 14 of the NW 14 of Section six man's addition, thence southeasterly 11, Township 12, Range 9 E. of the W 1/2 of the SE 1/4 of Section 31, John Banning and whe were over bill being the instrument that re- third of a crop, but at this time, when third of a crop, but at this time, when (6). Township eleven (11) North, in a straight line to the southeast 6th P. M., thence west to the south- Township 12, Range 9, thence west (6). Township eleven (11) North, in a straight line to the southeast 6th P. M., thence west to the south- a the rortheast corner of the NM Range nine (9) East of the 6th P. M. corner of Lot 8, Block 2, Wortman's west corner of the NE14 of the to the northeast corner of the N1/2 in Cass county, Nebraska, and running Addition, thence southeasterly in a SW 14, thence south to the southeast of the NW 14 of the NW 14 of the west corner of the NE14 of the SE14 Block 4, Saline Ford, thence east to ner of the NW 14 of the SE14 of Sec- Township 11, Range 9, thence south

SE 14 of the SE 14 of the SW 14 of the corner of Lot 18. Block 9, Stam- of the NW 14 of the SW 14 of the SE 14 NE14 of Section 30, Township 12, baugh's 1st Addition, thence north of Section 9, Township 12, Range 9, Range 9, thence north to the south- to the southwest corner of Lot 21, thence south to the northeast corner west corner of the NE14 of the NE14 Block 6, Stambaugh's 1st Addition, of the SW14 of the SW14 of the Section 30, Township 12, Range thence east to the southeast corner SE14 of Section 9, Township 12, suant to said Chapter 144 of the Ses-

tired lumber merchant, who has been Mr. and Mrs. Fred Spangler was the NE14 of Section 30, Township 12, the northeast corner of Lot 23, Block southeast corner of the SE14 of the acting for the past two years as a scene of much activity on Wednes- Range 9, thence east to the south- 6, Stambaugh's 1st Addition, thence SW 4 of the SE 4 of Section 9,

The commission has seven mem- daughter, Mrs. Reuel Sack, enter- 19, Township 12, Range 9, thence tion, thence east to the northwest of the NW14 of the NE14 of the bers, Mr. Good being one of three tained some twenty members of the north to the northwest corner of the corner of Lot 1, Block 6, Stambaugh's NE14 of Section 16, Township 12, NE% of the SE% of the SE% of the 1st Addition, thence northeasterly in Range 9, thence south to the south-There were also about twenty visi- SE14 of Section 19. Township 12. a straight line to the southwest cor- east corner of the SW14 of the SW14

other two "pro bono publico" mem- tors to enjoy the splendid hospitality Range 9, thence east to the north- ner of Lot 12, Block 23, Stambaugh's of the SE14 of the NE14 of Section Utica, where they will make their home in the future as Mrs, Fore-man's mother has been in very poor

MONDAY, MAY 28, 1928.

ter of Section 3, Township 12, Range south line of the NW14 of the NE14 of the N14 of the SW14 of the SE14

9, thence south to the southwest cor- of Section 1, Township 12, Range 9 of Section 29, Township 12, Range


Notice is hereby given that pur- ner of the NW14 of the NW14 of the E. of the 6th P. M., to a point in said 9, thence north to the northeast cor-

suant to Chapter 144 of the Session SE14 of Section 3. Township 12, line 100 feet distant at right angles ner of the S12 of the SW14 of Sec-Laws of Nebraska for 1927, the De- Range 9, thence east 240 rods to the to the center line of the main track tion 29, Township 12, Range 9, partment of Public Works of the northeast corner of the SE14 of the of the C. B. & Q. R. R. Co., thence thence west to the northwest corner State of Nebraska has determined NW14 of the SW14 of Section 2, southwesterly parallel to and 100 of the E12 of the SE14 of the SW14

> of the E% of the SE% of the NW% of Section 6, Township 11, Range of the SE14 of the NW14 of Section 6. Township 11, Range 9, thence north to the southeast corner of the N1% of of Section 6, Township 11, Range 9, thence west to the place of beginning

Notice is hereby given that pursion Laws of Nebraska for 1927, an election will be held at the office of the County Clerk of Cass county, Ne braska, between the hours of 8:00 o'clock a. m. and 6:00 o'clock p. m., on the 19th day of June, 1928, at which election the question of the include the area above described shall be determined.

Any person may cast one vote for each acre of land or fraction thereof man's mother has been in very poor health for some time past, and it has been necessary for Mrs. Foreman has been necessary for Mrs. Foreman or municipal, owning or having an easement in any land or lot, may vote at such election, the same as an individual may. The executor, administrator, guardian or trustee of any person or estate interested shall have the same right to vote.

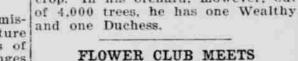


sion authorized by the last legislature and one Duchess. to study the compensation laws of

Nebraska and recommend changes hereto, Governor McMullen has appointed F. A. Good of Lincoln, re-

state administration.

who were selected by the governor Social Workers Flower club. to represent the general public. The



has been necessary for Mrs. Foreman to be close in order to assist in the of Walton G. Roberts. eare of the mother.

home of Mr. and Mrs. Ray Clarke two will serve on behalf of employwho now lives west of Alvo and near ers. These are: Labor-Theodore Jensen, Omaha Waverly, but who formerly resided Miss Esther Rosenow, and therefore Fred A. Eissler, Lincoln, member of there is joy at the home of grand- legislative committee for state fedfather C. F. Rosenow as well as is eration and past president and secalso grandmother well pleased. All retary of Lincoln carpenters' union. Employers-Clyde B. Dempster are doing nicely.

Art Dinges and wife were visiting Beatrice, Dempster Mill Manufacturfor last Sunday afternoon at the ing Co. (for those carrying own liahome of Mrs. Dinges parents, George bility insurance): H. G. Hoerner, driving over in their auto after noon. Omaha Manufacturers' association, say that republican state leaders SE 4 of Section 26, Township 13 N., Range NW 4 of Section 22, Township 12, They expected to have gone over to (for those who purchase their in-Plattsmouth, but did not get startsurance.)

ed, on account of other duties in time to make the long drive in time to hear the Shriner band, which they were desirous of listening to.

Completes Work of Assessing

to be placed at its disposal and nec- delegate. assessors which is the lot of the assistance furnished by regular de- it has learned that Ambassador state of Nebraska to secure, for this partments of the state government. Houghton will be approached on the

Will Get Clerical Help

year, has just completed his work of No appropriation was made for its question at the earliest opportunity listing the property of Greenwood use and the members will serve with- as republican leaders, expecting a required, and was over to Platts- personal expense claims for allowance Governor Smith, if the governor is mouth on Thursday and made his by the next legislature, however. returns

Did Excellent Work.

The class in manual training at ance as it may need in its deliberathe Alvo consolidated school, did ex- tions," said Governor McMullen in cellent work during their term of announcing its personnel. "Also the study, and under the direction of commission may call upon the leg-professor Jesse Brant, were able to islative reference bureau for assist-turn out some very excellent jobs ance and clerical heln." turn out some very excellent jobs, ance and clerical help."

Miss Pauline furnished the materials It is anticipated that Chairman would grace any home.

will convene.

WANTED TO BUY

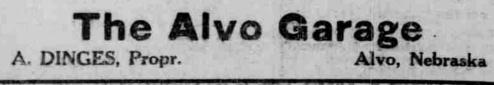
Cows, Heifers and Calves, Inquire of T. H. Pollock or L. C. Likewise. Phones No. 1 and 36, Plattsmouth.

Have you anything to buy or sell? Fred takes up his summer school Try a Journal Want Ad. work.

Business Is Good!

We have been having a good run of work at the Garage and we are thanking our friends for same. We would call your attention to the excellent line of Oils. Greases and Accessories. We are making some very good prices on Tires and Tubes at this time that will save you money.

> Come and See Us for Your Auto Wants



by Emily Stava, accompanied by Mrs. NW 1/4 of the SW 1/4 of Section 20, 12, Block 29, Stambaugh's 2nd Addi- to the southeast corner of the NW 1/4 Mumm, reading by Mrs. Hull, song Township 12, Range 9, thence east tion, thence north to the intersection of the SE14 of Section 16, Township A little girl baby gladdened the spokesmen of organized labor, and member gave a quotetion for the SW 4 of the north line of Pearl street with 12. Range 9, thence east to the member gave a quotation befitting of the NW14 of Section 20, Town- the east line of Folsom's Addition, northeast corner of the NW14 of the the day

ship 12, Range 9, thence north to the thence west to the west line of Lot SW 14 of the SW 14 of Section 15, northwest corner of the SW 14 of the 6. Block 2, Folsom's Addition pro- Township 12, Range 9, thence south After a few moments of visiting, an elaborate two course luncheon NE¹/₄ of the NW¹/₄ of Section 20, duced to the north line of Pearl to the southeast corner of the NW¹/₄ in Alvo. Mrs. Clarke was formerly president state federation of labor; was served, after which all wended Township 12, Range 9, thence east street, thence north on the west line of the SW 14 of the SW 14 of Section Township 12, Range 9, thence ast their homeward way impressed with to the northeast corner of the SE14 of Block 2, Folsom's Addition pro- 15, Township 12, Range 9, thence of the NE'4 of the NW'4 of Section duced north to the north line of Sec- east to the northeast corner of the which shall be signed by the voter, the profitable way in which the af-

ternoon was spent. HOUGHTON FOR SENATOR

20. Township 12, Range 9, thence tion 1, Township 12 N., Range 9 E. SE⁴ of the SW⁴ of the SW⁴ of the SW⁴ of the the start have thereon a list of the north to the northwest corner of the of the 6th P. M., thence west 15 rods, Section 15, Township 12, Range 9, SW 14 of the NW 14 of the SE 14 of more or less, to the southwest corner thence south to the south line of Sec- claims the right to vote. Section 17, Township 12, Range 9, of Section 36, Township 13 N., Range tion 15, Township 12, Range 9, New York, May 25 .- The New thence east to the northeast corner 9 E., thence north to the southwest thence west to the northeast corner

York Herald-Tribune tomorrow will of the SW14 of the NW14 of the

have decided to ask Alanson B. Range 9, thence north to the north- 9 E., thence east to the northeast Range 9, thence south to the south-Houghton, ambassador to Great west corner of the NE¹/₄ of the corner of the SE¹/₄ of the NE¹/₄ of the NW¹/₄ of the NW¹/₄ of the SE¹/₄ of the SE¹/₄ of the SE¹/₄ of the NW¹/₄ of the NW¹/₄ of the SE¹/₄ of Section 21, Township 13 North, NW¹/₄ of the NW¹/₄ of Section 22, United States senator this year. The Township 12, Range 9, thence east Range 10 East of the 6th P. M., Township 12, Range 9, thence west Under the terms of the resolution ambassador is expected home from to the southwest corner of the SE14 thence south to the southeast corner to the north and south half section or Lots passed by the last legislature which London next week to attend the re- of the NE⁴ of Section 17, Township of the NE⁴ of Section 17, Township of the NE⁴ of Section 21, Township 12, or Lots______ or Lots_______ or Lots_______ or Lots______ or Lots__ authorized the governor to name this publican national convention in 12, Range 9, thence north to the 31, Township 13 N., Range 10 E. of Range 9, thence south to the south-

commission, a room in the capitol is Kansas City as a New York state north to the SW 4 of the SW 4 of the SW 4 of the SW 4 of the NE 4 of the NE 4 of the NE 4 of the NW 4 SE% of the NE% of Section 17, dred fifteen (1815) feet, more or less, of Section 21, Township 12, Range Charles Appleman, one of the best essary clerical and stenographical The Herald-Tribune will say that Township 12, Range 9, thence east to the southwest correct of the SE14 9, thence west to the southwest correct of the SE14 9. to the northeast corner of the SW 14 of the SW 14 of the SE 14 of the NW 14 ner of the SE 14 of the NE 14 of the For Formation of District of the SE¹/₄ of the NE¹/₄ of Section of the SE¹/₄ of Section 31, Township NW¹/₄ of Section 21, Township 12, 17, Township 12, Range 9, thence 13 N., Range 10 East of the 6th P. Range 9, thence south to the southnorth to the northwest corner of the M., thence northwest 15.15 rods, west corner of the NW 14 of the SE 14 precinct, and doing the other things out pay. It is expected they will file hard fight to carry the state against NE% of the NE% of the NE% of more or less, to the northwest corner of the NE¼ of the SW¼ of Section Section 17. Township 12, Range 9, of the SW14 of the SW14 of the SE14 21, Township 12, Range 9, thence the formation of such district shall thence west to the southwest corner of the NW14 of the SE14 of Section east to the northeast corner of the place a cross in the square opposite the democratic presidential nominee, "Labor Commissioner Kennedy or desire an early start in the cam- of the SE'4 of Section 31, Township 13 N., Range 10 E. of SW 14 of the SW 14 of the NW 14 of the Word "Yes" appearing on said

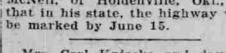
8. Township 12, Range 9, thence the 6th P. M., thence north 10 rods the SE14 of Section 21, Township ballot. north to the northeast corner of the to the northwest corner of the NW 1/4 12. Range 9, thence south to the SE14 of the SW14 of the NE14 of of the SW14 of the SE14 of the south line of Section 21, Township the formation of such district shall Section 8, Township 12, Range 9, NW 1/4 of the SE 1/4 of Section 31, 12, Range 9, thence west to the place a cross in the square opposite

few years, is still in the baseball thence north to the northwest corner ner of the SE14 of the NE14 of the thence south to the southeast corgame and is taking as great an in- of the NW14 of the NE14 of Section SW14 of the NW14 of the NW14 of the NW14 of the NE14 of the

and a stand library lamp was built Good will call the commission to-by Paul Sutton, which is a most ex-cellent piece of womkmanshin and a working program. It has a little cellent piece of womkmanship, and a working program. It has a little ond base for the Piattsmouth team of the SE'4 of Section west 14.14 rods to the southwest corner of the NW 4 one which has pleased Miss Pauline very much, and well she might be for if a great many years ago on the home would grace any home thereto, before the 1929 legislature Emil will be seen in the left garden Section 5. Township 12, Range 9, the southwest corner of the NW14 of the NW14 of the NW14 of the SE14

Emil will be seen in the left garden Section 5, Township 12, Range 9, the southwest corner of the NW 4 of the NE 4 of the SW 4 of Section 21, Town- 28, Township 12, Range 9, thence so called D. A. R. blacklist has orand keen batting eye as well as his of the SE14 of the SW14 of the SE14 of the SW14 of Section 31, Town-Fred A. Rothert, athletic coach of base stealing help to keep his team of Section 5, Township 12, Range 9, ship 13 N., Range 10 E. of the 6th of the ganized under the name of the Sons Fred A. Rothert, athletic coach of the local High school, departed this morning for Peru, where he will be joined by his brother and they will then motor to their home at Harvard, Nebraska, for a short visit before Fred takes up his summer school

Emporia, Kas., May 24 .- A permanent Kansas "Broadway of Amer-



Omaha, where they will spend the day visiting with friends and looking, of the NW ½ of Section 3, Township 12 N., Range 9 E. of the Township 12, Range 9, thence west necticut's governor, through the after some matters of business. 12. Range 9, thence east to the cen- 6th P. M., thence west along the to the southwest corner of the N½ heavy verdured countryside.

Such election shall be by ballot.

The ballot shall be in the following form:

DRAINAGE DISTRICT ELECTION BALLOT

List of Property on which Vote is Based

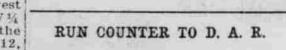
Description -- Section or Lot ----Township or Block____; Range or ...; Number of Acres

> YES NO 17 Signature of Voter.

Persons desiring to vote in favor of

Persons desiring to vote against

ty, Nebraska.



New York, May 25 .- A group of thence north to the northwest corner of the SW¹/₄ of Section 4. Township 12. Range 9, thence east to the north-east corner of the SE¹/₄ of Section 4. Township 12. SW¹/₄ of the SW¹

bingoria, Kass. and y 2. - 2, product of the SW4 of Section 4. Township used 14.12 toos mixest corner of the SE4 of the set score as a functional or section 3. Township 12. Range 9. thence east to the north-section 4. Township 12. Range 9. thence north to the southwest corner of the SE4 of the SW4 of Section 3. Township 12. Range 9. thence south west corner of the SE4 of the SW4 of Section 3. Township 12. Range 9. thence west to the north-section 2. Township 12. Range 9. thence west to the southwest corner of the SE4 of the SW4 of Section 3. Township 12. Range 9. thence west to the southwest corner of the SE4 of the SW4 of Section 3. Township 12. Range 9. thence west to the southwest corner of the SE4 of the SW4 of Section 3. Township 12. Range 9. thence west to the southwest corner of the SE4 of the SW4 of Section 3. Township 12. Range 9. thence west to the southwest corner of the SE4 of the SW4 of Section 3. Township 12. Range 9. thence west to the north-sector of the SE4 of the SW4 of Section 3. Township 12. Range 9. thence west to the southwest corner of the SE4 of the SW4 of Section 3. Township 12. Range 9. thence west to the north-sector of the SE4 of

any of his helpers will be available paign. to the commission for such assist-STILL IN BASEBALL GAME

