


EVER in the history of the trade in this locality have we been more successful or better satisfied with the immense trade we are receiving in all lines.

> A Comparison of Goods and Prices

ALWAYS DOES THE .. WORK ..



# FARM MACHINERY, WAGONS & BUGGIES

In the Machinery line we have the King of all in larest, up-to-date McCormick Harvesters and Mowers, and it is needless to assure you that they also DO THE WORK.

We have also a full and complete line of Mc-Cormick Hay Rakes and Jenkins Sweeps, Stackers, etc.; they will DO THE WORK.

In Farm Wagons and Buggies we will from now till after the 4th of July make

## SPECIAL PRICES

and give you goods that are without a peer in the market. Young man, let us sell you one-they WILL DO THE WORK.

## FURNITURE

In the Furniture line we are wearing a broad smile of the kind that don't wear off, and all we ask of our patrons is an opportunity to make a comparison. We assure you this will DO THE WORK.

We Have a Complete Line of Undertaking Goods, and Have had Twenty Years Experience

O. F. BIGLIN

O'Neill, Nebraska

till herein, Stephen J. Weekes, filed in the office of the clerk of the district court within and for Holt county, Nebraska his petition against Louis Grimstead, Mrs. Louis Grimstead and the county of said defendants to satisfy adders and full name unknown, and prayer of which is to foreclose a certain real estate take mortgage. executed by the defendant to louis Grimstead admx, as a single man to the Nebraska Mortgage & Investment Company for the sum of five hundred and fifty (853,00) dollars upon northwest quarter (NWM), of section twentyone (21), in township twentyfive (25), north of range fifteen (10). west of the sixth (6), P. M. in Holt county, Nebraska, on the 3i day of July A. D. 188s. That there is now due and owing to plaintiff upon said bond, notes and mortgage the sum of sixteen hundred (1600,00), dollars. You and each of you are required to answer said petition on or before the 7th day of September A. D. 1903 or the alligations of said petition on or before the 7th sum of sixteen as true and decree rendered accordingly.

STEPHEN J. WEEKES, Plaintiff.

5-4 By E. H. Benedict, His Attorney.

The commissioner appointed to locate a road commencing at a point on the soute side of the right of way of the Fremont Eikhorn.

The commissioner appointed to locate a road accordingly.

STEPHEN J. WEEKES, Plaintiff.

The commissioner appointed to locate a road commencing at a point on the soute side of the County Clerk.

State of Nebraska, and the county is fired without reference therence of the 4th day of Sept. 1993, or such road will be leved upon the following real estate takes taked at \$22.03 and accruming costs, I have the total county. County Clerk is added to the first and the county of the said of the right of way of the such the property of said defendants. to satisfy that the property of said defendants. to satisfy that the property of Said to the twenty-county of the said property of the said property of the said p

NOTICE.

NOTICE.

State of Nebraska, County of Holt, s.s.

To whom it may concern:

The commissioner appointed to locate a road commencing at southwest corner of section thirty-three, township thirty-two, range nine, in Holt county, thence north 80.00 chains, thence west 80.26 chains, thence north two miles, thence west one half mile, thence north 25 chains, thence north fifty-six degrees forty-five minutes, west 25.07 chains, thence north forty-eight degrees ten minutes west 22.37 chains, thence north sixty-seven degrees. west 48.50 chains, thence north twenty-six degrees, west 9.38 chains, thence north twenty-six degrees, west 9.38 chains, thence north eight/degrees and thirty minutes, west 28.32 chains, thence north sixty-one degrees thirty minutes, west 11.13 chains, thence north ten degrees, west 11.13 chains, thence north twenty degrees, west 9.47 chains, thence north forty degrees fifty-five minutes, east 3.61 chains, thence north one degree thirty-five minutes, west 16.16 chains, thence north twenty-four degrees. east 2.70 chains to conterf of south end of bridge over the Niobrara river, has reported in favor of the establishment thereof, and all objections thereto or claims for damages must be filed in the county clerk's office on or before noon of the 29th day of August, A. D. 1903, or such road will be established without reference thereto.

A survey and field notes of the above pro-

A survey and field notes of the above pro-osed road are now on file and can be seen at the office of the county clerk.

5-4 E. S. GILMOUR, County Clerk.

SHERIFF'S SALE.

By virtue of an order of sale, directed to me from the Clerk of the District Court of Holt county, Nebraska, on a judgment obtained before the Clerk of the District Court of Holt county, Nebraska, on the 2nd day of Februsry, 1903, in favor of John G. Noss as plaintiff and against Frank O. Appleby, Letty Appleby, his wife. Charles C. Ely, Letty Appleby, his wife, real name unknown and southeast quarter of section fourteen (14) township twenty-seven (27) north of range nine (9) west of the 6th p. m. and N. G. Moore, as defendants for the sum of One thousand, one hundred thirteen Dollars and 55 cents, and the costs taxed at 26.53 and accruing costs, I have levied upon the following real estate taken as the property of said defendants, to satisfy said Order of Sale, to wit:

The southeast quarter of section fourteen (14) in township twenty-seven (27) north of range nine (9) west of the 6th p. m., in Holt county, Nebraska.

And will offer the same for sale to the high-

NOTICE.

State of Nebraska, County of Holt, ss.

To whom it may concern:
The commissioner appointed to locate a road commencing at a point on the soute side of the right of way of the Fremont Elkhorn and Missouri Valley Railroad where said right af way intersects with the half section line between the southeast and southwest quarter of section eleven, township twenty-seven, range ten, in Holt county, Nebraska, running thence northwest along the south side and parallel with said right of way to a point where said right of way intersects with the section line between sections nineteen and thirty, township twenty-eight, range ten has reported in favor of the establishment thereof, and all objections thereto or claims for damages must be filed in the county cierk's office on or before noon of the 12th day of September, 1903, or such road will be established without reference thereto.

6-4

E. S. GILMOUR, County Clerk.

NOTICE FOR PUBLICATION.

Department of the Interior, Land Office at O'Neill, Nebraska, July 22, 1903.

Notice is hereby given that the following named settler has filed notice of her intention to make final proof in support of his claim, and that said proof will be mand before Register and Receiver U. S. Land Office at O'Neill, Nebraska, on August 25, 1903, viz: MALVINA BENEDICT, H. E. No. 18248. for the N½ NE¾, E½ NW¾ Sec. 28, T 28 N. 4 R. 12 W.

22 W.

She names the following witnesses to prove his continuous residence upon and cultivation of said land, viz.

Charles Ingersoil of O'Neill, Neb., Maud Kline, of O'Neill, Neb., Patrick O'Connor, of O'Neill, Neb., Paul Butler, of O'Neill, Neb., kueben Butler of O'Neill, Neb., 4-6

S. J. WEEKES, Register.

BIIDGE NOTICE.

Sealed proposals will be received at the office of the County Clerk, O'Neill, Nebraska, until 120 clock, noon, September 4, 1903, for the construction of a bridge across Dry Fork Creek between sections fifteen and twenty-two, township twenty-six, range eleven, Holt county, Nebraska. Said bridge to be a pile and stringer bridge forty feet long and sixteen feet wide. Bidders to furnish plans and specifications. Bid to be sealed and marked "proposal for bridge." The board reserves the right to reject any or all bids.

E. S. GILMOUR, County Clerk.

BRIDGE NOTICE.

BRIDGE NOTICE.

Sealed proposals will be received at the office of the County Clerk, O'Neill, Nebraska. until 12 o clock, noon, September 4, 1903, for the construction of a bridge on section line between sections thirty-three and thirty-four township twenty-six, range ten, about 100 rods north of township line running east and twenty-six. Baid bridge to be a pile and stringer bridge forty feet long and sixteen feet wide. Bidders to furnish plans and specifications. Bids to be sealed and marked ',proposals for bridge." The board reserves the right to reject any or all bids.

64 E.S. GILMOUR, County Clerk.

On the orlowing a call each extact eath as property of said defendants, to satisfy said order of sale, to-wit: The north east quarter of section thirty five (35) township thirty two (32) range ten (10) west of 6th P. M. In fiolt county, Nebraska. And will offer the same for sale to the high-five (35) township thirty two (32) range ten (10) west of 6th P. M. In fiolt county, Nebraska. And will offer the same for sale to the high-five (35) township thirty two (32) range ten (10) west of 6th P. M. In fiolt county, Nebraska. And will offer the same for sale to the high-five (35) township thirty two (32) range ten (10) west of 6th P. M. In fiolt county, Nebraska. And will offer the same for sale to the high-five (35) township thirty two (32) range ten (10) west of 6th P. M. In fiolt county, Nebraska. And will offer the same for sale to the high-five (35) township thirty two (32) range ten (10) west of 6th P. M. In flot county, Nebraska. And will offer the same for sale to the high-five (35) township thirty two (32) range ten (10) west of 6th P. M. In flot county, Nebraska. And will offer the same for sale to the high-five (35) township thirty two (32) range ten (10) west of 6th P. M. In flot county, Nebraska. And will offer the same for sale to the high-five (35) township thirty two (32) range ten (10) west of 6th P. M. In flot county, Nebraska. And will offer the same for sale to the high-five (35) township thirty

reference thereto.

Plat and field notes are now on file and can be seen at the office of the County Clerk.

R. S. GILMOUR,
County Clerk.

NOTICE.

State of Nebraska, County of Holt, ss.
To whom it may concern:
The commissioner appointed to locate a road commencing at a point thirty-three feet at right angle from the right of way of the Fremont Elkhorn and Missouri Valley railroad and on east line of section twenty-three, township twenty-nine, range thirteen, and not the north side of the track, thence along the north side of same and thirty-three feet from the north line of right of way at the point of commencement to a point on the west line of same section same distance away and at right angles from main track; thence south on line between sections twenty-three and twenty-two to a point at south end of bridge, said point being 39.34 chains north of isoutheast corner of section twenty-two township twenty-nine, range thirteen; thence south hirty-two degrees, west 17.50 chains; thence south 13.70 chains to south line of section; thence east on south line of section ten chains to the southeast corner of same and there terminate, has reported in favor of the establishment thereof, and all objections thereto or claims for damages must be filed in the County Clerk's offide on or before noon of the 14th day of September, A. D. 1903, or such road will be established without reference thereto.

Plat and survey are now on file and can be seen at the office of the County Clerk.

SHERIFF'S SALE.

SHERIFF'S SALE.

By virtue of an order of sale, directed to me from the Clerk of the District Court of Holt county, Nebraska, on a judgment obtained before the Clerk of the District Court of Holt county, Nebraska, on the 18th day of May, 1903, in favor of G. A. Hamilton as plaintiff, and against H. N. McKee, and wife Mrs. H. N. McKee first and full name unknown, W. D. Mathews, and Mrs. W. D. Mathews, first and full name unknown, Hugh E. Coen, and Mrs. Hugh E. Coen, first and full name unknown, and the county of Holt, Nebraska, Mortage and Investment Company, Charles P. Wright, and Mary C. Wright as defendats, for the sum of eight hundred four dollars and no cents, and the cost taxed at \$24.85 and accruing costs, I have levied upon the following real estate taken as property of said defendants, to satisfy said order of sale, to-wit:

The north east quarter of section thirty five (35) township thirty two (32) range ten (10) west of 6th P. M. in Holt county, Nebraska.

And will offer the same for sale to the high-

BRIDGE NOTICE.

BRIDGE NOTICE.

Sealed proposals will be received at the office of the County Clerk. O'Netll, Nebraska, until 12 o'clock. September 4, 1903, for the construction of a sixty-foot span at the Badger bridge across the Niobrara river, and for the putting in of five ice breaks at said bridge; and for the putting in of five ice breaks at the bridge across the Niobrara river known as the Grand Rapids bridge; and for the putting in of seven ice breaks at the bridge across the Niobrara river known as the Grand Rapids bridge; and for the putting in of seven ice breaks at the bridge across the said river near Lynch; and for the taking out of the stone abuttment in the bridge, known as the Whiting bridge, on the north side and putting in a new stone abuttment and one ice break at that bridge, Also a separate bid for the putting in of a piling abuttment at said bridge. Bidders will be required to furnish their own plans and specifications and to file seperate bids for each bridge. The bids for the Badger bridge shall be made with the understanding that the counties will furnish sixty 3x12 in. plank fourteen feet long, otherwise all material to be furnished by bidder.

Bids to be sealed and marked "proposals for bridge." The county board reserves the right to reject any or all bids.

6-4

E. S. GILMOUR. County Clerk.

REAL OLD PERSIAN RUGS

Value of the Genuine Hand-Made Article is Enormous

The value of a real old Persian rug lies in the number of hand-made knots to the square inch. A silk rug which was sold the other day for £5,000, and which was catalogued as "Middle Persia," was six feet eleven inches in length and four feet ten inches in width, and contained 780 hand-tied Persian knots to the square inch. Although nearly 300 years old, it was in excellent condition, with the exception of one end, which had been slashed by the sharp knife of some vandal during the time it was on exhibition at a recent show. amount of work expended in this fabric must have been immense, a single inch, it is computed, taking one man thirteen hours to complete.

Twine and machine oil at the

Champion binders, mowers, hay rakes and sweeps—the best made and at the very lowest figure. Call before making your purchase.

NEIL BRENNAN


# GOLLMAR BROS. noon of the 14th day of Sept., A. D. 1903, or such road will be established without reference thereto. 7-4 E. S. Gllmour, County Clerk.

**Triple Circus, Elevated** Stages, Roman Hippodrome Free Horse Exhibit and Deep Sea Aquarium

gigantic undertaking, head and shoulders above our so-called rivals

TWENTY FUNNY OLD CLOWNS

A multitude of riders, leapers, aerialists, aeronauts, gymnasts, charioteers and everything pertaining to the circus world. Big double menagerie of all the brute creation. Herd of big elephants.



Gollmar Bros.' \$20,000 Feature, the only REAL LIVING HIPPOPOTAMUS in Captivity

A savage blood sweating terror of the river Nile; the weird man slaying monster; the only one in the known world on exhibition; afternoon and evening in Gollmar Bros. millionaire menagerie.


Five bands of music, 3 circus rings, elevated stages, 500 men and women employed, 300 horses and ponies. Morning at 10 o'clock a grand collossal

## Free Street Parade

A Mammoth Free Street Show 7--OPEN DENS OF WILD BEASTS--7

Ponderous marching elephants. An amazing wonderland. Ten different kinds of music. A big double procession of shining armor, glittering dens, band chariots, rich and rare costumes of silks and satins, tableaux, floats, comedy provokers—a perfect blaze of splendor majestically moving upon the public highway at 10 o'clock.

Two Rerformances, Afternoon & Evening Doors open at I and 7 o'clock



Will Exhibit at O'Neill on Thursday, August 27