NORTH, PLATTE SEMI-WEEKLY TRIBUNE

MEDAL GIVEN BY DAUGHTERS OF Misses Anna McLean and Margaret on the north and south center ling in Half (E%) of Section Twenty-eight AMERICAN REVOLUTION TO MAXWELL GIRL.

Johnston left Thursday for Denver where they will spend several weeks visiting

RESOLUTION

been awarded the medal by the Daugh- soil its elevator at Ogalalla to local ters of the American Revolution to parties there for \$20,000.00 the eighth grade pupil in Lincoln Tom Slevers, Manager of the Rob-County who passed the beat examin- erts Music Co. left Wednesday for ation in United States History. When Gothenburg, from which place he will the first examination was given, there drive to Lincoln. He will spend severwere six pupils who earned a grade of al days there before returning to 100 per cent. A re-examination was North Platte. held to determine which of the six

was entitled to the medal.

The six pupils who earned 100 per cent in the first examination were: Board of County Commissioners of Ruth Griffith, Maxwell, Nellie Vedder, Lincoln County, State of Nebaska, on North Platte, Nelson Rittenburg, Dick- the 25th day of June, 1921, declaring ens, Donald Spencer, Wallace., John Kuns, Wallace, Lowell Huntington, Maxwell.

The Daughters of the American certain bridges. Revolution intend to give a prize every year for excellence in United States History.

Bros, brand-the styles that sold for \$1.50 and \$1.00 now offered at 49 cents.

cents.

EDWARDS-REYNOLDS CO.

RESOLUTION. WHEREAS, the County Board of their regular meeting of June 25, Rivers under Section 2973 of the Compiled Statutes of Nebraska

NOW THEREFORE BE IT RE-SOLVED that the County Clerk be inof Commissioners to repair immedi- following itemized prices for said reately any damage done to bridges dur- pairs and construction of the above ing the recent flood by at least one described bridges; publication in some newspaper of reneral circulaton in the County of Lincoln, State of Nebraska.

Passed and approved this Sth slay of July, 1921.

E. W. SPRINGER. T. M. COHAGEN. HENRY COKER. County Commissioners.

Attest: (SEAL) cubic foot, .95. A. S. ALLEN, County Clerk.

NOTICE TO BIDDERS

Notice is hereby given that sealed bids will be received by the City Council of the City of North Platte, Nebraska, for the Construction of an extension to the Fire Station of said. city. Plans and specifications of the work to be done and material to be nobis, Architect, North Platte, Nebras- .091/2. All hids must be filed with the The Council reserves the right pair work \$75.00. 1921. to reject any and all bids.

For handling Old Lumber, tearing out, per M feet BM,

(33) West of the 6th P. M.; the Hershey bridge over the North Platte Riv-Lowell Huntington of Maxwell has, The Leypoidt - Pennington Co. has or north of Hershey, located on sec tion lines between Socilona Eight (S) aul Nine (9). Townsh p Fourteen(14) Range Thirty-two (32) West of the 6th P. M.; the Bostwick bridge over the South Platte River south of Hershey, located between Section Twentyright (28) and Twenty-nine (29,) and Thirty-two (32) and Thirty-three(33) Township Fourteen (14), Range Thir ty-two (32) West of the 6th P. M.; the North River bridge over the North Platte River north of North Platte, located in East Half (E%) of Sec WHEREAS a certain resolution was tion tion Twenty-eight (28), Township Fourteen (14), Range Thirty (30) outy enacted and passed by the West of the 6th P. M.; the Osgood Bridge over the South Platte River. south of North Platty localed in that an emergency exists and author-West Half (W%) of Sections Four izing the Board of County Commission-(4) and Nine (9), Township Thirteen ers to enter into a contract immediate-(13), Range Thirty (30) West of the for the repair and restitution of 6th P. M.; the Lincoln Highway bridge over the North Platte River. NOW, THEREFORE BE IT REeast of North Platte, located on sec SOLVED that since the above resolution authorized the Board of Courtion lines between Section Thirty-five ty Commissioners to enter into a con-(25) and Thirty-six (36), Township tract immediately for the repair and Fourteen (14), Range Thirty (20), and SILK HOSIERY-famous WILSON restitution of certain bridges, we, the Section One (1) and Two (2), Township Thirteen (13), Range Thirty (30). Board of County Commissoners hereby authorize and direct the Allied all West of the 6th P M.; the Maxwell bridge across the Platte River Contractors Inc. of Omaha, Nebraska, to repair the Osgood Bridge south of located through Section Twenty-eight (28), Thirty-two (32), Thirty-three North Platte, Nebr., through Sections 4 and 9, Township thirteen, range (33), Township Thirteen (13), Range Twenty-eight (28), and Section Six thirty- west of the 6th P. M., and also build a temporary wood bridge at the (6). Township Twelve (12), Range following location: At Osgood Bridge Twenty-eight (28), all west of the Commissioners of Lincoln County, in through Sections 4 and 9, township 5th P. M.; the Brady bridge across ththirteen, range thirty west of the 6th Platte River, located through Sections 1921, declared an emergency existed P. M. Said Allied Contractors Inc. to Eleven (11), Fourteen (14), Fifteen for the sepair of bridges over the furnish all machinery, labor and ma- (15), Twenty-two (22), Twenty-three North and South Platte and Platte terial necessary to repair and build (23), Twenty-six (26) and Twenty the above described bridges accordseven (27), Township Twelve (12) ing to the complete satisfaction of the Range Twenty-seven (27), West o Board of County Commissioners; and the 6th P. M., have been damaged due that said Board of County Commis- to the extreme righ water caused structed to give notice to the Public sioners of the County of Lincoln, State floods in the North and South Platte of the intention of the County Board of Nebraska, hereby agree to pay the Rivers during the month of June, 1931 to such an extent that they have been conflemned for passage by the Boar of County Commissioners of Lincol:

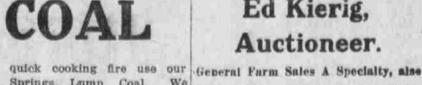
County, and; WHEREAS, it is necessary for the County to repair, construct or recon nent use, in place per M ft, BM struct said bridges and approaches immediately so as not to seriously in convenience the public and to pro tect such portion of the bridges nov Mass Concrete, in place, per cubic standing, make all of the bridge. passable and safe for travel, and: Architectural Concrete in place, per WHEREAS, there are no fumils in the Treasury of the County available Dry Excavation, per cubic foot, .03. for said purpose and the said amount Wet Excavation, per cubic foot, is far in excess of the ordinary revenue derived from taxation and the Rock Excavation, per cubic foot, .60. County Board cannot levy a tax suf ficient to defray the said cost, and; WHEREAS, the Board of County Placing forms and patterns for architectural concrete per 100 feet BM commissioners deem it expedient, desirable, and proper to issue and sell negotiable bonds of the County, to be styled and known as Internal Im Tewnship 14, Eange 30 West of the For any re-inforcing steel or other Fir lumber, untreated, in place per \$1000,00 each and numbered from 1 Platte, located in West Half (W1/2) of City Clerk not later than July 21, M ft. BM, for new work \$65.00; for re- to 165 inclusive, in the sum of \$165,- Section 4 and 9, Township 13, Range 900.00 for the aforesaid purpose, and; 30, West of the 6th P. M.; the Lincoln

Eection Thirty-two (22), Township (28), Township Fourteen (14), Range Fourcean (14), Raage Thirty three Thirty (30) West of the 6th P. M. the Osgood bridge over the South Platte River, south of North Platte, located in West Half (W%) of Sections Four (4) and Nine (9), Township Thirteen (13), Range Thirty (30), West of the 6th P. M.; the Lincoln handle only the better grades Highway bridge over the North Coal Platte River, east of North Platte, located on section lines between Sections Thirty-five (35) and Thirty-six (36), Township 14, Range 30 and Sections Ong (1) and Two (2), Township 13, Range 30, all West of the 6th P M.; the Maxwell bridge across the Platte River, located through Sections Twenty-eight (28), Thirty-two (32), Thirty-three (33), Township 13, Range 28, and Section Six (6), Township 12, Range 28, all West of the 6th P. M.; the Brady bridge across the Rlatte River located through Sections Eleven (11), Fourteen (14), Fifteen (15), Twenty-two (22), Twenty-three (23), Twenty-six (26) and Twenty seven (27), Township 12, Range 27 West of the 6th P. M., all of said bridges being located in said County Sec. 2. That at said election the following question shall be submitted to the electors of the County and printed upon the ballots to be used

thereat, to-wit:

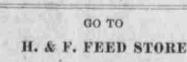
"Shall Lincoln County, Nebraska, issue and sell the negotiable bonds of the County, to be styled and know as Internal Improvement bonds of Lincoln County, Nebraska, in denominalons of \$1000.00 each and numbered from 1 to 165 inclusive in the sum of \$165,000.00, to bear interest at six (6%) per cent per annum, payable semi-annually, and \$16,500,00 of such bond issue to become due and payable ton(10) years from the date of theis issue and \$16,500.00 of such issue to become due and payable each year after said ten (10) year period until all are paid; the said bonds to be issued for the purpose of paying for the repair. construction or reconstruction of the ollowing described bridges in said ounty, including the approaches hereto. namely: the Birdwood Precinct bridge over the North Platte River north of Sutherland, between Sections lines 4 and 5, and 8 and 9, Township 14, Range 33 West of the 6th P. M : the South Platte bridge over the South Platte River, south of Sutherland, located on north and south center line of Section 32, Township 14, Range 33 West of the 6th P. M.; the Hershey bridge over the North Platte River north of Hershey, located on Section lines between Sections 8 and 9, Township 14, Range 32 West of the 6th P. M.; the Bostwick bridge over

the South Platte River, south of Hershey, located between Section 28 and 29, and 32 and 33, Township 14, Range 32 West of the 6th P. M.; the North River Bridge over the North Platte River north of North Platte, located ted in West Half (W¹/₂) of nd 9. Township 13. Range the 6th P. M.; the Lincoln idge over the North Platte of North Platte, located lines between Sections 35 vnship 14. Range 30, and WHEREAS, the Board of County Highway bridge over the North Platte



For Rock Springs_ Lump Coal. We

> ARTIFICIAL ICE & COLD STORAGE CO.



For Millet Seed and Feed Phone 639W

HERMINGHAUSEN & FROMAN.

OTIS R. PLATT, M. D., Physician and Surgeon X-RAY Disgnosis and Treatment Calls answered Day and Night. Over Union State Bank. Phone 296.

W. T. PRITCHARD

Graduate Veterinarian Ex-Government Veterinarian and ex assistant deputy State Veterinarian Hospital 315 South Vine Street. Hospital Phone 633. House Phone 633.

DRS. STATES & STATES

Chiropractors

5, 6, 7 Building & Loan Building. Office Phone 70. Res. Phone 1242

DR. J. R. MCKIRAHAN Practice Limited to Diseases of

Women and Surgery

OVER REXALL DRUG STORE Phones-Office 113. Residence 265

STATEMEN'T Of the Conditio

closure Loans on stock or pass book 1,400.00 Real estate, office 27,420.14 9,492.15 Cash Delinquent interest, fines,

1,191.00 1,335.17 Furniture and fixtures ,

Ed Kierig, Auctioneer.

Real Estate, References and Dates of First National Bank.

North Platte, Nebraska.

CANCER REMOVED By Harmless Remedies.

CHAS. R. DEVER, M. D.

307 Brownell Block. Lincoln, Nebr.

WYLIE WALKER

Expert Plano Tuner and Repairer.

Leave orders at 914 W. 4th St.

Or Phone 334.

Office 340 Housel 25?

DR. W. I. SHAFFER **Osteopath** Physician

Over the Oasis. North Platte.

GEO. B. DENT Physician and Surgeon

Special Attention Given to Surgery and Obstetrics Office-Building & Loan Building

Phone: Office 130. Residence 115

HOWARD YOST

Dental Surgeon Oral Prophylaxia Mouth Hygiene Phone 307 Twinem Bldg-

Office phone 241. Res. phone 217

L. C. DROST,

Osteopathic Physician North Platte, Nebraska

Knights of Columbus Building.

JOHN S. SIMMS, M. D. Special Attention Given to Surgery McDonald Bank Building

Office Phone 83 **Residence** 38

> DR. HAROLD FENNER Osteopath

OVER HIRSCHFELD'S

Office Phone 333 Res. Phone 1020

DR. REDFIELD

ated July 10, 1921. O. E. ELDER. (SEAL-City Clerk.

NOTICE TO BIDDERS.

Notice is hereby given that sealed Nebraska at the office of O. E. Elder, of the 21st day of July,1921 for the 10 sale of \$100,000 Water Works Improvement Extension Bonds; and for new work .55, for repair work .65. the sale of \$65,000.00 Sewer Extenat the rate of six per cent per annum nary and July of each year; and are value of said work. an incumberance on the property of the whole of said city. Payable twenty of July, 1921 years from date. Optional after five years from date. A certified check for one per cent of the amount of said bonds will be required with each bid. The Council reserves the right to reject any and all bids Dated July 10, 1921.

O. E. Elder.

City Clerk.

(Seal)

Select your Paper at Home

PHONE 1061J

PHIL DEATS

for repair work \$11.00. feet BM for new work \$11.00, for repair work \$13.00.

Placing forms for Mass Concrete per 100 feet BM \$8.00.

bids will be received by the City chors each, for new work \$1.00, for Council of the City of North Platte repair work \$1.25.

For any other Hardware per pound City Clerk of said city until 7 p. m. for new work .09, for repair work

Wakeleld Sheet Piling for Coffer-

Wakefield Sheet Piling for perma

Round Piling 8 in. Tops, driven in

place, per lineal ft, .95.

dams, in place, per M ft. BM \$85.00.

\$95.00

foot, .82.

\$9.00

For any Overhaul per ton mile, for For any other work, materials or sion Bonds. Seperate bids will be re- labor not mentioned above and for dated July 1, 1921, and are of denomi- spans in the river-Cost plus 15 per nations of \$1,000.00 and draw interest cent overkead, plus 10 per cent profit. And that said prices above meninterest payable semi-annually, Jan- tioned are the fair and reasonable

Passed and approved this 8th day

E. W. SPRINGER. M. COHAGEN, HENRY COKER, County Commissioners Attest: A. S. ALLEN,

(SEAL) County Clerk RESOLUTION.

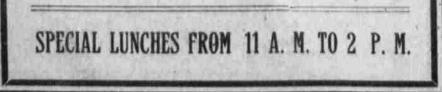
Thousand Certain Bridges

NOW OPEN **King Fong Cafe** Choice American and Oriental Foods Served . . in a Tasteful Manner at Fair Prices - .

WE AIM TO PLEASE

Bread and Butter, Potatoes, Coffee or Tea and Dessert at Lunch Time, Served With Each

Meat Order.



for new work \$8.00 commissioners is authorized by the laws of the State to submit to the on section lines between Sections 35 For Replacing Old Lumber, per M qualified electors of the County the and 36. Township 14, Range 30, and For any Pile Straps, Drifts or An- interest, and principal of such bonds well bridge across the Platte River. as the same becomes due, and,

WHEREAS, it is apparent and it is Township 13, Range 28, and Section 4 estimated that the cost of the repairs. In Township 12, Range 28, all West of Stock loans 3354,600.00 stock loans 2,900.00 above described bridges, including the Platte River Located through Sac the approaches thereto, it at lease tions 11, 14, 15, 22, 23, 26 and 27 the sum of \$165,000.00.

NOW SOLVED by the Board of County Com- levied sufficient to pay the interest on ceived for each issue. Said bonds are the removing of the old concrete missioners of the County of Lincoln, such bonds as it accrues and to proin the State of Nebraska, as follows: Sec. 1. That a special election of tion of such bonds at their maturity. the qualified electors of the said Coun- FOR issuing negotiable bon's of Linty of Lincoln, be and is hereby called and ordered to be held on the 16th day of August, 1821, between the hours of 8:00 o'clock A.º M. and 8:00 o'clock P. M., for the purpose of voting upon the question of issuing and selling the negotlable bonds of the County, to be styled and known as Internal Improvemen bothis of Lincoln County Nebraska, in denominations of \$1000.00 each and numbered from 1 to 165 inclusive, in the sum of \$165,000.00 the said bonds to bear an interest rate

Resolution Providing for the Calling of 6 per cent per annum, on coupons and holding of an Election to Autho- attached, payable cemi-annually at rize the Issuing and Sale of Bonds the office of the County Treasurer of of Lincoln County, State of Nebras- Lincoln County, Nebraska, and proclaim and give notice of the places ka, in the Amount of One Hundrel \$16,500.00 to become due and payable and time of holding such election as Dollars ten (10) years from the date of issue: (\$165,000.00) to Pay for the Repairs, \$16,500.00 of said bonis to become ordered and directed to give such no-Construction and Reconstruction of due eleven (11) years after date of tice of such election by publishing for

Fourteen (14), Rauge Thirty-three due and payable fifteen (15) years af- to-wit: The Sutherland Courier, Wal-(33) West of the 6th P. M ; the South ter Mate of issue; \$16,500.00 to become lace Winner, Hershey Times struction or reconstructioon of the empowered and instructed to take all following described bridges, including the approaches thereto namely: the Birawood Precinct bridge over the North Platte River north of Sutherland between Section lines Four (4) and Five (5) and Eight (8) and Nine (9), Township Fourteen (14), Range Thirty-three (33) West of the 6th P South Platte River, south of Sutherland, located on north and south center line of Section Thirty-two(32).

shy, located on section lines bet veen Section Eight (8), and Nine(9), Township 14. Range 32, West of the 6th P. the Bostwick bridge over the South Platte River, south of Hershey, located between Section Twenty-(28) and Twenty-nine eight (29), and Thirty-two (32) and Thirtythree (33), Township 14, Range 32 West of the 6th P. M.; the North River bridge over the North Platte River north of North Platte, located in East

question of issuing said bonds and of Section 1 and 2, Township 13, Range Membership and transfer fees levying the necessary tax to pay the 30, all West of the 6th P. M.; the Max- Rents and office building relocated through Sections 28, 32, 33

above described bridges, including the Platte River, located through Sec-Township 12, Range 27, West of the THEREFORE, BE IT RE- 6th P. M., and shall an annual tax be vide a sinking fund for the redemp-

> coln County, Nebraska, to be styled and known as Internal Improvement bonds of Lincoln County, Nebraska, in denominations of \$1000.00 each numbered from 1 to 165 inclusive in the sum of \$165,000.00, as above described.

AGAINST issuing negotiable bonds of Lincoln County, Nebraska, to be styled and known as Internal Improvement bonds of Lincoln County, Nebraska, in denominations of \$1000.00 each numbered from 1 to 165 inclusive in the sum of \$165,-000.00, as above described.

Sec. 3. That the County Clerk shall by law required, and he is hereby bridges, to-wit: The Birdwood Pre- of issue; \$16,500.00 to become due and Telegraph and the North Platte Semicinct bridge over the North Platte payable thirteen (13) years after date Weekly Tribune, official newspapers River north of Sutherland, between of issue; \$16,500.00 to become due and of said County, and likewise by pub-Section lines Four (4) and Five (5), payable fourteen (14) years after lishing for four (4) weeks prior to and Eight (8) and Nine (9), Township [Inte of issue; \$16,500.00 to become sail date in the following newspapers. and years after date of issue; \$16,500.00 to public places in each of the election years after date of issue; \$16,500.00 twenty (20) days prior to said date of

> such other and further steps as may he necessary to proovide for the holding of said election, printing the ballots therefor, furnishing the necessary tally-sheets or books anti stationery with which to conduct the election and ascertain the returns, and to fully provide for and conduct said special elecgeneral County elections and obtain returns thereof.

Sec. 4. The voting places where Township 14, Range 33, west of the this election shall be held are the reg-6th P. M.; the Hershey bridge over the ular voting places at which general North Platte River noith of Her- elections are held in the various wards General election was held.

Passed and approved this 11th day of July, 1921. W. SPRINGER. T. M. CAHAGEN, HENRY COKER, County Commissioners.

Attest. A. S. ALLEN. County Clerk. (SEAL)

1,101.20 celpts 1,204.4

\$680,947.02 Total DISBURSEMENTS withdrawals running stock and dividends Withdrawals paid-up stock. Withdrawals dividend on paid-up stock Salaries 61,096.77 199,000.00 46,998.6

Other expense 9,492.10 495.86

Subscribbed and sworn to before me this 6th day July, 1921. H. D. WIESE, Notary Public Approved:

roved: IRA L. BARE FRANK N. BUCHANAN W. R. MALONEY, Directors.

Hoagland & Carr, Attys. LEGAL NOTICE

To all persons interested in the es tate of Rudolph Thanel, deceased. You are hereby notified that on the 6th day of July, 1921, Mark L. Smith Administrator of the estate of Rudolph Thanel, deceased, and one of issue; \$16,500.00 to become due and four (4) weeks prior to the said date the defendants in the action brought WHEREAS, the following described payable twelve (12) years after date of said electioon in the North Platte by George H. Smith to foreclose mortgage upon the real estate owned by said estate, filed his answer and cross-petition in said foreclosure proceedings, and in his cross-petition prays for a license to sell Lots 1 and 3 of Section 7 and the W1/2 of the SE¼ of Section 6, Township 16 Platte bridge over the South I latte due and payable sixteen (16) years River, south of Sutherland, located after date of issue; \$16,500.00 to be-come due and payable seventeen (17) Brady Vindicator, and also by posting election notice in at least three (3) estate and allowances and costs of administration, alleging that there is become due and payable eighteen (18) precincts in the County not less than not a sufficient amount of personal property on the possession of said beome due and payable nineteen such election, and such notice shall Mark L. Smith, Administrator, to pay (19) years after date of issue; and the embrace and state the question to be said debts, and prays that the moneys said bonds to be issued for the pur- submitted as hereinbefore set out and derived from the sale of said properpose of paying for the repair, con- recited, and the said Clerk is hereby ty to be first applied to the "aument of said debts and allowances 1 if in sufficient to pay all of said donts, allowances and the mortgage which the plaintiff George H. Smith is foreclosing, then that the balance of the real estate of the said estate, being Lots 6 and 7 and the E% of the SW14 of said Section 6, be sold and that the widow's homestead interest M.; the South Platte bridge over the tion as is required by law to conduct in said quarter be decreed and set aside to her out of the proceeds of

said sale. WHEREPON it is ordered that all pear before me at Chambers in the city of Sidney in Cheyenne County in or precincts of the County, and at this Judicial District on the 3rd day which said polling places the last of September, 1921, at the hour of 10 tion and to hear and adjust all obto said Mark L. Smith, Administrator, to sell and allow to be sold so much shall be necessarf to pap the above heard and determined. described debts and expenses. J. L. TEWELL,

Judge of the District Court.

PHYSICIAN, OBSTETRICIAN Surgeon, X-Ray

Calls Promptly Answered Night or Day Phones Office 642, Residence 676

DERRYBERRY & FORBES, Licensed Embalmers

Undertakers and Funeral Directors

Day Phone 41 Night Phone Black 588

NOTICE OF SALE

J. V._ Romigh has a Warehouseman's Lien against one Ford Runabout, color red, Motor No. 318722, deposited and left at J. V. Romigh Garage, on September 5th, 1920, by Wm. B. Farrel, and said automobile is held on the account of Wm. R. Farrell in the amount of \$131.00 and accrued costs.

By virtue thereof and to cover said claim J. V. Romigh will sell at public auction at Romigh's Garage on July 13th, 1921, at 6th and Locust Streets, 1 o'clock P. M. to the highest bidder for cash the said automobile above described.

J. V. Romigh, Lien Holder. By Hoagland & Carr, Attys.

> John Grant, Attorney. NOTICE OF PETITION

Estate No. 1825 of George Lannin, deceased in the County Court of Lincoln County, Nebraska.

The State of Nebraska. To all persons interested in said Estate take notice that a petition has been filed for the issuance of Letters of Administration to Emma Lannin, and for the appointment of Emma Lannin as Administratrix of said estate which has been set for hearing herein on July 12th, 1921, at 10 o'clock a. m. Dated June 20th, 1921.

WM. H. C. WOODHURST. (SEAL) County Judge.

NOTICE OF BIRDWOOD IRRIGA-TION DISTRICT.

Notice is hereby given that the assessor in and for the Birdwood Irrigation District, Lincoln County, Nebraaka, has completed the assessment for said district and has delivered same to the Secretary. The Board of Directors is hereby called to meet at persons interested in said estate ap- the office of the Secretary on SE14 of Sec. 36, T. 15, R. 32, Tuesday, July 5, 1921, to act as a Board of Equaliza-A. M. to show cause, if any there be, jections to the assessment. The said why a license should not be granted Board to remain in session as long as necessary, not to exceed ten days, of the above flescribed real estate of during which time all objections to said Rudolph Thanel, deceased, as the assessment and valuation will be

Dated this 8th day of June, 1921. MARY C. MCNEHL, Secretary.