LEGAL ADVERTISING	LEGAL ADVERTISING	LEGAL ADVERTISING	LEGAL ADVERTISING	LEGAL ADVERTISING	
Berial No. 012627.	Serial No. 012707.	to John Keefe, Eugene, Oregon;	ions of Acts of Congress approved	SUMMARY	
Notice for Publication		three years a U.S. surveyor and tim-	June 27, 1906 (34 Stats., 517), and	of Collections, Disbursements and	<b>Buy Snow</b>
Department of the Interior, U. S.		berman. An opportunity to get a	March 2, 1907 (34 Stats., 1224), pursuant to the application of Hen-	Balances for the 1st Half End- ing June 30th, 1914	DUY SILUW
Land Office at Alliance, Nebraska,	A Design of the second design of the second s		ry J. Wilson, Serial No. 016007, we	E. M. MARTIN, County Treasurer	
May 22, 1914.	17, 1914.	town and market.	will offer at public sale, to the high-	COLT MOREONIC	I White
NOTICE is hereby given that For-	NOTICE is hereby given that Mary	28-3673-to aug 15	per acre, at 9 o'clock a. m., on the	To Cash on hand for'ded, \$47,756.32 To 1909 Tax collected . 23.98	White
est R. Allen, of Lakeside, Nebraska,	Brice, of Lakeside, Nebr., who, on Nov. 28, 1910, made Homestead En-	Legal Notice	19th day of August next, at this of-	To 1909 Tax collected . 23.98 To 1910 Tax collected . 1.02	
Who, on October 31, 1910, made	try, No. 012707, for 814, 814 NE 4.	TO ROBERT M. MASON:	luce, the following tract of land:	M	
W14 SW14 Sec. 3 Lot 2. S14 NE4 :	S1/2 NW1/4 Sec. 5, N1/2 NW1/4, SE1/4	You are hereby notified that on	The S <sup>1</sup> / <sub>2</sub> SE <sup>1</sup> / <sub>4</sub> and S <sup>1</sup> / <sub>2</sub> SW <sup>1</sup> / <sub>4</sub> of Sec. 31, T. 26 N., R. 43 W. 6th P.	To 1019 Tax collocted 50 167 901	
BE4 : SE4 SW4 Sec. 4, N% NE-	NW 1/4. Section 8, Township 25 N.,	the 4th day of November, 1912, 1, the undersigned, F. W. Harris, pur-	M. This tract is ordered into the	To school land-lease 1,643.78	Dicau
14: SE14 NE14 Sec. 9, W14 NW14.	Range 44 W. of 6th Principal Merid-	chased at public tax sale of the treas-		To Inheritance tax 19.10	1
Sec. 10, T. 22 N., SW 4 SE 4, Sec-	lian, has filed notice of intention to	urer of Box Butte County, Nebraska, the following described premises sit-	too rough for cultivation	av vall appende a vi ot.	1
tion 33, Township 23 North, Range	make Final Three Year Proof, to es-	uated in Box Butte County, Nebras-	Any persons claiming adversely the above-described land are advised	To June app't rec'd of st.	from your grocer or at
44 W. of 6th Principal Meridian, has	tablish claim to the land above des-	ka, to-wit: The Southeast Quarter	to file their claims, or objections, on	Treas 1,865.75	our bakery. We also
aled notice of intention to make Fin-	cribed, before Register and Receiver, U. S. Land Office, at Alliance, Ne-	of Section 9, Township 25, Range 48, Box Butte County, Nebraska, for the	or before the time designated for	To State aid 100.00 To Misc. Col.—Co. gen. 27,679.98	make all kinds of pastry,
al Three Year Proof, to establish	braska, on the 25th day of Aug.,	taxes for the year 1911, and E. M.	W. W. WOOD, Register.	To fines and license ool. 17.00	
before Register and Receiver, U. S.		Martin, then County Treasurer of Box Butte County, Nebraska, issued	H I FILLS Dessises	To Automobile 348.00 To sewer lateral 1.052.33	and carry a complete line
Land Office. at Alliance, Nebraska,		Treasurer's Certificate of tax sale	31-6t-461-3750	To sewer lateral         1,052.33           To interest on         86.71	of soft drinks and confec-
on the 17th day of July, 1914.	Peter J. Long, of Lakeside, Nebr.;	No. 259 therefor, and I have since		To redemptions 2,196.88	tionery.
Caimant names as witnesses:	Thomas L. Briggs, of Antioch, Nebr.;	paid as subsequent taxes after same became due and delinquent, the tax-	Sealed bids will be received by the	To fees 137.75	
Frank DeFrance, M. A. Longan,	Charles L. Baggs, of Lakeside, Nebr.;		city of Alliance, Nebraska, until 8 p.	\$135,657.62	
Geo. E. Morgan, Tom Brown, all of		premises were taxed for the year	m., July 21, 1914, for	DISBURSEMENTS	I
Lakeside, Mebr.	W. W. WOOD, Register.	1911 in the name of Charles Mason, and in the years 1912 and 1913, in		By State Treas.' receipt	
W. W. WOOD, Register.	29-71-451-3659	the name of Robert M. Mason.	and hose wagon with one forty (40)	No. 89490 5,374.55 By State Treas.' receipt	Stonhonson
25-74-436-3529	Serial No. 013359.	You are further notified that after	gallon Chemical tank on same, with	No. 89490 642.27	Stephenson
	Notice for Publication	date of service of this notice that I	hose body of twelve hundred (1200)	By State Treas.' receipt	
Serial Mo. 015062. Notice for Publication	Department of the Interior, U. S.	will apply to the treasurer of Box	feet capacity, with divisional body	No. 89490 728.01 By State Treas.' receipt	& Reed
Department of the Interior, U. S.	Land Office at Alliance, Nebr., June	Butte County, Nebraska, for a tax	fully equipped.	No 20100 000 000	111 Box Butte Ave. Phone 133
Land Office at Alliance, Nebraska,	17, 1914.	deed for said Southeast Quarter of Section 9. Township 25, Range 48.	Parties submitting proposals are to furnish their own specifications.		
May 25, 1914.	NOTICE is hereby given that Sim-	Box Butte County, Nebraska.	The city reserves the right to reject	By State Treas.' receipt	***************************************
B. Miller, of Alliance, Nebraska, who	eon O. Ganoung, of Pawlet, Nebras- ka, who, on April 19, 1911, made	F. W. HARRIS, Purchaser and Owner of	any and all hide	No. 89490 1,433.77	
on July 27, 1912, made Homestead	Homestead Entry, No. 013359, for NE14 N14 SE14 N14 SW14 Sec.	said Certificate.	Payments will be made as cash	By Co. Gen. Warrants re- deemed 12,921.50	
Entry, No. 015062, for Lots 3, 4, 5,	NE14, N14 SE14, N14 SW14, Sec.	Dated this 1st day of July, 1914.	\$1,000, balance on short terms.	By Co. road wts. r'd'm'd 4,831.12	
SW4: S% SW%; SW% SE%, sec.	30, T. 23 N., R. 43 W.; NE % SW %,	31-4t-453-3736	Address all bids as follows: To		General
30, NW1 NE14; W14, Section 31	N14 SE14, Sec. 25, Township 28	Legal Notice	Geo. F. Snyder, City Clerk, Alliance,	Tax	u u u u u u u u u u u u u u u u u u u
Township 24 North, Range 47 W. of 6th Principal Meridian, has filed no	Horn, nange as w. or our rimerpar		Nebraska. For furnishing Fire Apparatus.	coupons 2,227.16	
tice of intention to make Final Sol-	Meridian, has filed notice of inten-	Lite Lite Jam of Measurehow 1010 I	The second	By school orders paid — local Tax 24,489.50	Contractore
dier's Three Year Proof, to establish claim to the land above described		the undersigned, F. W. Harris, pur-	GEO, F. SNYDER, City Clerk	By High school 67.50	<b>Contractors</b>
before Register and Receiver, U. S	to countrate charter to the main above	I Chased at public tax sale of the treas	99 51 9880	Sewer laterals 859.69	
Land Office, at Alliance, Nebraska	reiver U.S. Land Office at Alliance	urer of Box Butte County, Nebraska, the following described premises sit-		Sewer Maintenance         1,133.36           Spec. sewer         272.51	
on the 20th day of July, 1914. Claimant names as witnesses:	Nebraska, on the 24th day of Aug.	uated in Box Butte County, Nebras-	Souled proposals will be reasized	Sewer bond 1,575.00	
Virgil Putman, Mrs. Martha Pat		ka, to-wit: The Northeast Quarter of Section 8, Township 24, Range 48	by the Board of County Commission-	By City Rects, Alliance. 4,518.42 By Village Treas. rects,	
more, Leonard Burrow, Glen Miller all of Alliance, Nebraska.	Claimant names as witnesses:	Box Butte County, Nebraska, for the	ers of Box Butte County, Nebraska,	Hemingford 022.00	We Construct
W. W. WOOD, Register.	Martin Rochford, of Elisworth	taxes for the year 1911, and E. M.	at the office of the County Clerk, in the Court House, in Alliance, Box	Alliance Bond Fund	we construct
25-7t-438-3533	Nebr.; Lou Trester, of Lakeside, Ne		Butte County, Nebraska, until twelve	Library 457.47	CEMENT SIDEWALKS
Serial No. 015958.	br.; Thomas Ross, of Ellsworth, Ne		o'clock noon of the 12th day of Aug-	Court House bldg 21,775.00	<ul> <li>A second sec second second sec</li></ul>
Notice for Publication	Nohr	239 therefor, and I have since paid	ust, 1914, for the letting of the con- tract for a bridge, according to plans	Court House bond 1,625.00	or anything in the
Department of the Interior, U. S.	Nebr.	as subsequent taxes after same be- came due and delinquent, the taxes	and specifications, over the Niobrara	Alliance Floctric light 000.00	Cement Line
Land Office at Alliance, Nebraska May 28, 1914.	29-7t-450-3660	for 1912 and 1913; that said prem-	ka about one mile south of Mars-	Redemptions 9 102 99	
NOTICE is hereby given that Jos	I*	ises were taxed for the years 1911	land Nobrocko		Brick Work, Tile and
eph R. Duell, of Alliance, Nebraska	Bernar No. 010241.	1912 and 1913, in the name of Park- er F. Miller.	Each separate proposal must be		
who, on May 15, 1913, made Home stead Entry, No. 015958, for all o	Notice for Fublication	You are further notified that after	, accompanied by cash or a draft for the sum not less than five per cent		Plastering
section 6, township 22 north, rang	e Land Office at Alliance Nebraska	the expiration of three months from date of service of this notice that		\$100,001.02	Theorems
48 W. of 6th Principal meridian, ha filed notice of intention to make Fi	" June 26th, 1914.	will apply to the treasurer of Boy	E. M. Martin, County Treasurer, and	BALANCES State general fund 3,861.29	Old Fashioned Fire Places
nal Soldier's Three Year Proof. to	NOTICE is hereby given that Lew	Butte County, Nebraska, for a tax	to be forfeited to Box Butte County, for damages sustained in case the	State fund, Normal bldg 649.52	and Mantels
establish claim to the land abov	e who on March 25th 1011 mad	<sup>3</sup> Section 8, Township 24, Range 48	bidder, within ten days, after being	State fund, bridge 154.79	
described, before Register and Re ceiver, U. S. Land Office, at Alliance	Homestead entry, No. 013241, for	Box Butte County, Nebraska.	' notified of award fail to enter into		
Nebraska, on the 20th day of July	1 Couth Holf of Contion 17 and MIHI/	F. W. HARRIS.	contract for the work bid upon, and to give satisfactory surety bond for	Interest on school land. 1.643.78	
1914.	Section 20, Township 23 North	. said Certificate.	the full amount of the contract, for	Sinking fund, Dist. 6	a second rest and a second second
Claimant names as witnesses: Frank H. Palmer, George B. Mc	Range 47 West of Sixth Principa	Dated this 1st day of July, 1914.	the faithful performance of the con-	Co Conoral fund, Dist. 18 . 181.57	LUND & GLARUM
Gill, Samuel Shelton, George Curtis	Monidian has filed notice of inten	- 31-4t-454-3735	tract and a guarantee of materials and labor furnished.	Co. bridge fund 2,399.04	
all of Alliance, Nebraska.	to establish claim to the land above	e Legal Notice	The Board of County Commission-		Phone 249 Alliance, Nebr.
W. W. WOOD; Register. 26-71-441-3597	described, before the Register and	To Steve Banjoff, Steve Bakaloff		Sewer laterals 202.33	
· ·	Receiver of the United States Land Office, at Alliance, Nebraska, on the	d James V. Meyers, Anselmo B. Smith if alive, and if dead, The Unknown	Plans and specifications for the	High school fund 116.19	
Serial No. 012914.	26th day of August, 1914.	Heirs of Anselmo B. Smith.	bridge may be obtained of the Coun-	Spec. fund, sewer 21.90	
Notice for Publication	Claimant names as witnesses:	You are hereby notified that or	ty Clerk at his office in the Court	Alliance Bond fund City	

Department of the Interior, U. S. Land Office at Alliance, Nebraska, Fitzgerald, all of Alliance, Nebraska. chased at public tax sale of the treas-

NOTICE is hereby given that Hen- 30-7t-452-3721 ry J. Wilson, of Lakeside, Nebraska, who, on Jan. 19, 1911, made Home- Serial No. 013138. stead Entry, No. 012914, for Lots 4, 5, 6, Sec. 6, T. 25, N., R. 43 W. and Lots 1, 2, 3, 4, SW 14 NW 14 : SE 14 NE% : N% SE% Sec. 1, Lots 1, 2, June 16, 1914. SE4 NE% Section 2, T. 25 N., S14 SE%; Sec. 35, Township 26 North, Range 44 West of 6th Principal Mer- ka, who, on March 25, 1911, made subsequent taxes after same became idian, has filed notice of intention to Homestead Entry, No. 013138, for due and delinquent, the taxes for the make Final Three Year Proof, to establish claim to the land above described, before Register and Receiver, U. S. Land Office, at Alliance, Nobraska, on the 23rd day of July, 1914.

Claimant names as witnesses:

A. M. Wilson, of Ellsworth, Nobraska; Irwin White, of Lakeside, Nebraska; Frank D. Cody, of Lakeside, Nebraska; Harry Nye, of Lakeside, Nebraska.

W. W. WOOD, Register. 27-71-445-3699

Serial No. 012360.

## Notice for Publication

Department of the Interior, U. S. Serial No. 013639. Land Office at Alliance, Nebraska, June 16th, 1914.

NOTICE is hereby given that Ma- June 10, 1914. mie VanVleck, formerly Mamie Votabove described, before Register and 1914. Receiver, U. S. Land Office, at Alliance, Nebraska, on the 17th day of Bonus Lightner, of Angora, Nebr., Aug., 1914.

Ciaimant names as witnesses:

Walter R. ent, of Hay Springs, Nebraska; Lew Gammon, of Long Lake, Nebraska; Lee George, of Long Long Lake, Nebraska.

W. W. WOOD, Register. 28-71-449-3661

year.

Notice for Publication

Department of the Interior, U.S. Land Office at Alliance, Nebraska,

NOTICE is hereby given that Jens J. Bollerup, Jr., of Lakeside, Nebras-Township 23 North, Range 45 W. of Smith.

6th Principal Meridian, has filed notice of intention to make Final date of service of this notice that I Three Year Proof, to establish claim will apply to the treasurer of Box to the land above described, before Butte County, Nebraska, for a tax Register and Receiver, U. S. Land deed for said South Half of the Northeast Quarter of Section 3, Office, at Alliance, Nebraska, on the Township 24, Range 48, Box Butte 18th day of Aug., 1914.

Claimant names as witnesses: Jacob Herman, LeRoy M. Scott, D. L. Sturgeon, Willis Crowther, all Dated this 1st day of July, 1914. of Lakeside, Nebraska. W. W. WOOD, Register. 31-7t-448-3662

Notice for Publication

Land Office at Alliance, Nebraska, June 27, 1914.

Meridian, has filed notice of inten- scribed, before Register and Receiv- m., on the 19th day of August next, Proof, to establish claim to the land brasks, on the 11th day of August, land:

> Claimant names as witnesses: Glen W. Gentle, of Alliance, Nebr., D. Hull, of Angora, Nebr. W. W. WOOD, Register.

31-5t-447-3676

Large tract of good valley farm Lake, Nebraska; Dwight Farrow, of ing land just thrown open for free jul9-6t-456-3741 settlement, in Oregon. Over 200,-000 acres in all. Good climate, rich soil, and does not require irrigation

to raise finest crops of grain, fruit, Be careful you don't overlook our and garden truck. For large map, Land Office at Alliance, Nebraska, big club of four magazines which we full instructions and information,

George D. Workman, Peter R. the 4th day of November, 1912, I. Hou Workman, Julius Birkle and John the undersigned, F. W. Harris, pur-W. W. WOOD, Register, urer of Box Butte County, Nebraska, the following described premises sit-uated in Box Butte County, Nebraska, to-wit: The South Half of the Northeast Quarter of Section 3, 31-5t-459-3745 Township 24, Range 48, Box Butte County, Nebraska, for the taxes for the year 1911, and E. M. Martin, then County Treasurer of Box Butte County, Nebraska, issued Treasurer's Certificate of tax sale No. 238 therefore, and I have since paid as NW 1/4 NE 1/4; N 1/2 NW 1/4; SW 1/4 N- years 1912 and 1913; that said pre-W14: S14 Sec. 1: N14 NW14: SE14 mises were taxed for the years 1911, NW14: NE14 SW14 Section 12, 1912, and 1913, in the name of A. B. You are further notified that after

the expiration of three months from County, Nebraska. F. W. HARRIS,

Purchaser and Owner of 31-4t-455-3734

> Notice for Publication -Isolated Tract PUBLIC LAND SALE

Department of the Interior, U. S. Department of the Interior, U. S. Land Office at Alliance, Nebraska,

NOTICE is hereby given that, as NOTICE is hereby given that John directed by the Commissioner of the ruba, of Long Lake, Nebraska, who, Powers, of Angora, Nebraska, who, General Land Office, under provis- 

 on Sept. 23, 1910, made Homestead
 on June 28, 1911, made Homestead
 ions of Acts of Congress approved

 Entry, No. 012360, for SE¼
 SE¼
 Sec. 5; NE¼, N¼
 SW¼, N½
 SE¼
 Sec. 24, N¼
 and SE¼
 March 2, 1907 (34 Stats., 517), and

 Sec. 5; NE¼, N¼
 SW¼, N½
 SE¼
 Sec. 25, Township
 23
 North, pursuant to the application of Min Decider for Min First Natl. Bank
 Alliance Natl. Bank
 11,526.03

 SEM
 SEM
 Sec. 25, Township
 23
 North, pursuant to the application of Min Secience Natl. Sec. 26, W. of Sth. Privater March
 Secience Natl. Sec. 26, W. of Sth. Privater March
 Secience Natl. Sec. 26, W. of Sth. Privater March
 1,250.00

 SE% SE% Section 6; N% NE% of Range 50 W. of 6th Principal Merid-nie Snethen Cravath, Serial No. Sec. 7; N% N% Sec. 8, Township 26 ian, has filed notice of intention to 016612, we will offer at public sale. North, Range 45 W. of 6th Principal make Final Three Year Proof, to es- to the highest bidder, but at not less tablish claim to the land above de- than \$2.50 per acre, at 9 o'clock a. statement. tion to make Final Three Year er, U. S. Land office, at Alliance, Ne- at this office, the following tract of citizens.

> Lots 2, 3 and 4, Sec. 4, and Lot 1 of Sec. 5, T. 27 N., R. 44 W. 6th P.

Any persons claiming adversely Fred Woods, of Angora, Nebr., Arch the above-described land are advised idney Pills for over three years. I to file their claims, or objections, on first used them in Pleasanton, Iowa. or before the time designated for For years I had kidney complaint

> W. W. WOOD, Register. H. J. ELLIS, Receiver.

Notice for Publication -Isolated Tract PUBLIC LAND SALE

Department of the Interior, U. S. brought."

June 27, 1914.

are sending our subscribers this and a plat of several sections of exceptionally good claims, send \$3.40 General Land Office, under provis- burn Co., Props., Buffalo, N. Y.

Bids are to be sealed and address-Advertising fund ..... ed to M. S. Hargraves, County Clerk, Electric light bond .... and must be plainly marked on the Miscellaneous fund .... outside, "Proposal for bridge over M. S. HARGRAVES,

blanks by the thousands.

We keep on hand a large

stock at all times. If you

are in need of one or one

hundred phone 340 and

we will see that your

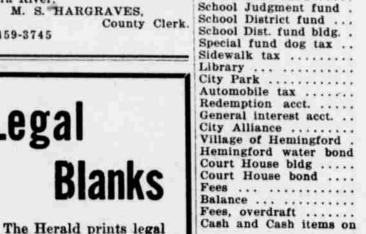
Herald Publish-

ing Co.

Alliance, - Nebraska

needs are filled.

Legal



Hall

hand . ..... 41,164.65 31-1t-460-3749

## STATEMENT OF

E. M. Martin, County Treasurer, for the 1st half, Ending 6-30, 1914 This is to certify that I, E. M.

Martin, County Treasurer of Box Butte County, do solemnly swear that the following is a true and correct statement of all receipts and disbursements for 6 months ending June 30th, 1914.

E. M. MARTIN, County Treasurer. Credits of County Treasurer on deposit:

Kountz Brothers Bankers. .\$ 353.95 First State Bank Hemingford . ..... First Natl. Bank Heming-......

**OUSE POWDERS** 

F. J. BRENNAN

are many, Lee's is the best

buy. First, because a pound

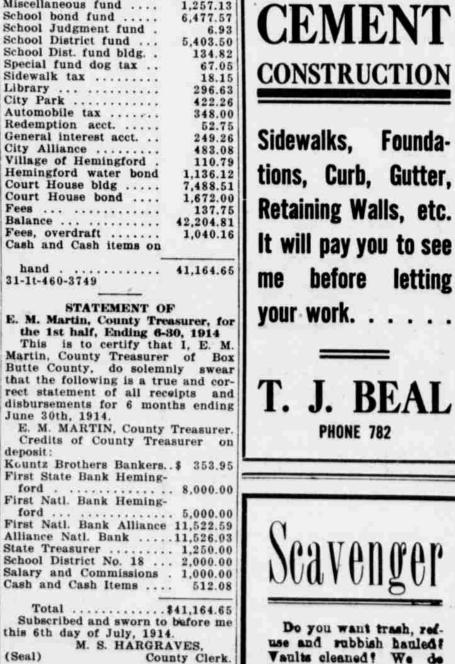
Don't take our word for it. Don't depend on a stranger's Salary and Commissions . 1,000.00 Cash and Cash Items ....

Read Alliance endorsement. Read the statements of Alliance

And decide for yourself.

Here is one case of it. Mrs. Robert Bicknell, 504 Big (Seal) Horn Ave., Alliance, Nebr., says: "I have known of the merit of Doan's was unable to find permanent and relief until I began using Doan's idney Pills. They removed the pain in my leins and also strengthened my back. Since then I have felt like a different person. I cannot recom-mend Doan's idney Pills too highly

buy. First, because a pound and a quarter for 25 cts. instead of the usual 15 ounces; second be-cause obtainable at most every town; third because complying the is economical and say to use as something that is economical and say to use as something that is economical and say to use as so it is to conders in 0.5 and Canada Write for the pondur books and pamphets. in return for the benefit they Price 50c, at all dealers. Don't simply ask for a kidney remedy ---

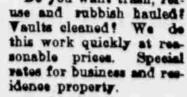


All Kinds of

1,159.34

2,058.54

.90



Phone 575

Pegg and Darnell