GOING CHEAP

effects of the recently deceased actor.

Sir Herbert Tree, the royal crowns

And sit upon a throne,

Or (maybe) hiss or groan.

For crowns are cheap today!

A jeweled scepter wave?

The public is their slave.

These be our kings today!

When they appear in town.

"This bauble fits a loathsome thing-

And rule the land, today!"

An eighty-shilling crown,

By all the common clay

In regal duds, to strut about,

shout,

roast-

For ever and a day,

And let this legend be affixed

To every crown, I say,

A scurvy knave who'd be a king

get part of the spoils .-- Record.

Real Estate, Loans and Insur-

J. D. EMERICK

Bonded Abstracter

I have the only set of Abstract

First National Bank Bldg.

Dr. King's New Discovery

soon starts you on the road

to recovery

ONCE tried, always used. That's

Books in Box Butte County.

verses:

#### PAGE FIFTEEN



Liberal Run of Sheep and Lambs and From About Steady to Fully a Quarter Lower-Feeder Grades Held Steady With Last Week.

Union Stock Yards, South Omaha, Neb., Nov. 18, 1919 .- The week opens with a liberal run of cattle, 18,000 reject all bids and re-advertise, if in head, largely belated western rangers. On both corn-feds and rangers suitable quire. for beef the market held steady and the same was true of the desirable feeders. Medlum and common stuff was slow and unevenly lower.

Quotations on cattle: Choice to prime beeves, \$15.50@17.00; good to choice beeves, \$13.50@15.00; fair to good beeves, \$12.00@13.00; common to fair beeves, \$10.50@11.50; choice to prime yearlings, \$16.00@17.50; good to choice yearlings, \$13.50@ i5.00; fair to good yearlings, \$12.00@13.60; common to fair yearlings, \$10.00@12.00; good to choice heifers, \$8.50@10.50; choice to prime cows, \$8.00@9.00; fair to good cows, \$6.50@7.50; cutters, \$5.50 @6.25; canners, \$5.00@5.50; veal calves, \$7.00@14.25; bologna bulls, \$5.25@7.00; beef bulls, \$6.50@8.50; choice to prime heavy feeders, \$11.50@ 12.50; good to choice feeders, \$10.00@ 11.00; medium to good feeders, \$8 00@ 9.50; common to fair feeders, \$7.00@ 8.00; good to choice stockers, \$10.00@ 11.00; fair to good stockers, \$8.00@ 9.50; common to fair stockers, \$6.00@ 7.50; stock helfers, \$6.00@8.00; stock cows, \$5.50@7.00; stock calves, \$150@ 10.50; choice to prime grass beeves, \$13.00@15.00; good to choice grass beeves, \$11.00@12.50; fair to good grass beeves, \$9.00@10.50; common to fair grass steers, \$7.50@0.00; Mexicans, \$7.00@8.50.

### Hogs Steady to Weaker.

very fair Monday's run of hogs showed, about 6,400 head, and they sold readily at prices that were very little lower than Saturday. Tops brought \$14.75, and bulk of the trading was at \$14.35@14.60.

# Lambs Sell 25c Lower.

The run of sheep and lambs was rather liberal, 23,000 head, and general trend of values was lower all along the line. Fat stock ruled weak to 25c of Alliance, if extended south to inlower-than last week, while feeder grades were generally unchanged.

Lambs, good to choice, \$14.25@14.75; lambs, fair to good, \$14.00@14.25; fleshy feeders, \$13.50@13.90; good 10 choice feeders, \$13.00@13.50; fair to good feeders, \$12.50@13.00; cull lambs, \$9.00@11.00; yearlings, \$10.25@11.60; wethers, \$9.00@10.00; ewes, good to choice, \$7.75@8.25; ewes, fair to good, \$7.25@7.75; good feeding ewes. \$6.25 @6.75; ewes, culls and canners, \$3.00 @5.00; breeding ewes, \$7.50@13.50.

is ordered. On the opening of bids | directed by the Commissioner of the not less than ten days. During said March 2, 1907 (34 Stats., 1224). period of postponement the owners pursuant to the application of Albon of record title representing a major- B. Hall, Serial No. 018623, we will ity of the abutting property owners offer at public sale, to the highest in such district, may file with the bidder, but at not less than \$4.00 City Clerk a petition for the use of per acre, at 10 o'clock a. m., on the a particular material for paving, in 15th day of December next, at this which event a bid on that material office, the following tract of land: shall be accepted, and the work be SW14 SW14 of section 34, township done with that material. In case 23, north of range 49, west of the Trade S'ow With Values Ranging such owners fail to designate the ma- Sixth principal meridian. terial to be used in such paving in Any persons claiming adversely

to be used, provided the mayor and sale. council may in any event at its option its judgment the public interest re-

The streets and avenues abutting upon said property within such distrist to be paved, unless objections are made in the manner and form October 8th, 1919. above stated, are as follows: All that portion of Box Butte Avenue of Tenth Street; all that part of to the City of Alliance, if extended Addition to the City of Alliance, if tersect said Sixth Street, and the east principal meridian. line of lot 24 in County Addition to

uated between the west line of lot sale. 12 County Addition to the City of Alliance, if extended north to intersect said Seventh Street, and the east line of lot 27 County Addition to the City of Alliance, if extended north to intersect said Seventh Street; all that part of Eighth Street situated between the west line of lot 6 block 8, second addition to the City of Alliance, if extended south to intersect said Eighth Street, and the east line of lot 29, County Addition to the City of Alliance, if extended south to interesect said Eighth Street; all that part of Ninth Street situated between the west line of lot 9, block 3 second County Addition to the City tersect said Ninth Street, and the

east line of lot 4 block L, Nebraska Quotations on sheep and lambs :: Addition to the City of Alliance, if extended south to intersect said 28, 1919.

Ninth Street, and all that part of Tenth Street situated between the west line of lot 4 block A, Sheridan Tenth Street, and the east line of lot 5, block M, Nebraska Addition to the City of Alliance, if extended south to intersect said Tenth Street.

of this notice is October 30th, 1919. day of December next, at this office,

A. D. RODGERS,

**City** Clerk

GRACE H. KENNEDY,

REFEREE'S SALE

ants by the Honorable E. B. Perry,

The southwest quarter of section

The terms of said sale to be cash,

Dated this 25th day of October,

Latham & Schroeder, Attorneys. 52

PUBLIC LAND SALE

Department of the Interior, U. S.

NOTICE is hereby given that, as

H. D. KEMPTON, Referee.

one the date of sale. Said sale to

Butte County, State of Nebrasks.

remain open for one hour.

1919.

Daniel Dunn, single, to Conrad for paving in such paving district, General Land office, under provi- Borstron, third 50 feet W14 of block the mayor and council shall post- sions of Acts of Congress approved 15, second addition to Alliance, \$1,pone action thereon for a period of June 27, 1906 (34 Stats., 517), and 550.00. George W. Wiltsey and wife to Henry Rath, lot 3, block 4, Hemingford, \$4,000.00. John J. Smith, single, to Charley Macak, lot 24, block 11, Hem'ngford, \$900.00. At a sale in Montreal of the stage

the manner, and within the time the above-described land are advised above provided, the mayor and coun- to file their claims, or objections, on cil shall determine upon the material or before the time designated for

> T. J. O'KEEFE, Register. J. C. MORROW, Receiver.

PUBLIC LAND SALE

Department of the Interior, U. S. Land Office at Alliance, Nebraska,

To be addressed as "Good my liege," NOTICE is hereby given that, as directed by the Commissioner of the Were rapture, so it seems to me: in said city between the south line General Land Office, under provi-Well, here's an opportunity, of Fifth Street, and the north line sions of Acts of Congress approved June 27, 1906 (34 Stats., 517), and Fifth Street situated between the March 2, 1907 (34 Stats., 1224), Why should not every profiteer west line of lot 21 County Addition pursuant to the application of Albon B. Hall, Serial No. 018618, we will south to intersect said Fifth street, offer at public sale, to the highest and the east line of lot 22 County bidder, but at not less than \$4.00 per acre, at 10 o'clock a. m., on the extended south to intersect Fifth 15th day of December next, at this Though czars and kaisers are deposed Street; all that part of Sixth Street office, the following tract of land: situated between the west line of SW14 SE14 of section 10; NW14 We've still got knavish autocrats lot 15 County Addition to the City NE% of section 15, township 22, In nobby suit sand shiny hats: of Alliance, if extended south to in- north of range 49, west of the Sixth

Any persons claiming adversely Let's stick on profiteering heads the City of Alliance, if extended the above-described land are advised south to intersect said Sixth Street; to file their claims, or objections, on Mean knivishness to advertise, all that part of Seventh Street sit- or before the time designated for Commercial greediness and lies,

> T. J. O'KEEFE, Register. J. C. MORROW, Receiver.

# ESTRAY NOTICE

Taken up, on the premises of the undersigned, located four miles east of Alliance, known as the James W. Breckner farm, on or about August 15, two spring calves, red, spotted face, without brand or other marks of identification. Owner may have same by proving property, paying for ance. .F. E. REDDISH, Reddish Block. keep and expense of advertising. JAMES W. BRECKNER.

#### PUBLIC LAND SALE

Department of the Interior, U. S. Land Office at Alliance, Neb., Oct.

Notice is hereby given that, as directed by the Commissioner of the General Land Office, under provisions Addition to the City of Alliance, if of Acts of Congress approved June extended south to intersect said 27, 1906 (34 Stats., 517), and March 2, 1907 (34 Stats., 1224), pursuant to the application of Maurice S. Peterson, Serial No. 018697, we will oferson, Serial No. 018697, we will of-fer at public sale, to the highest bid-BAD COLD GOT YOU? The date of the first publication der, but at not less than \$3.75 per acre, at 10 o'clock a. m., on the 24th

WANT TO BUY something? Hun-dreds of people weekly scan these want ad columns looking for what you or others have to offer. Get quick results by advertising in The Herald Waxt Ad depart-ment.

WANTED-A maid; elderly lady preof kings and queens brought four ferred; to take care of little girl, pounds apiece, and a local poet was inspired to write the following three years old, and general housework. Phone 200. WANTED-5 bright, capable ladies

Oh, who would be a sceptered knig to travel, demonstrate and sell dealers. \$25.00 to \$50.00 per week. Railroad fare paid. Write at once. GOODRICH DRUG CO., Dept. 786, What time one's humble subject Omaha, Nebr.

FOR SALE - 400 acre improved ranch, 2 miles from Antioch; 50 acres in crop; 90 acres of hay; balance good range. An ideal dairy and poultry farm to supply city of Antloch. Ready market for all produce. Far particulars see or write Thomas-Bald Investment Co., Al-For though 'tis not their cue to boast, liance, 43-tf-8244 They boss the world and rule the TEAM, harness and wagon for sale. Phone 624. Wm. Davidson. tf

> FOR SALE OR TRADE-My 12 room modern house, 2 lots. Nettie M. Campbell, Phone 712, 506 Cheyenne Ave.

Notice to Hunters. Keep off my ranch this fall and save trouble for me and both trouble and expense for yourself. J. R. PHELAN. 40-12t-8181

room, unfurnished house. Phone 163.

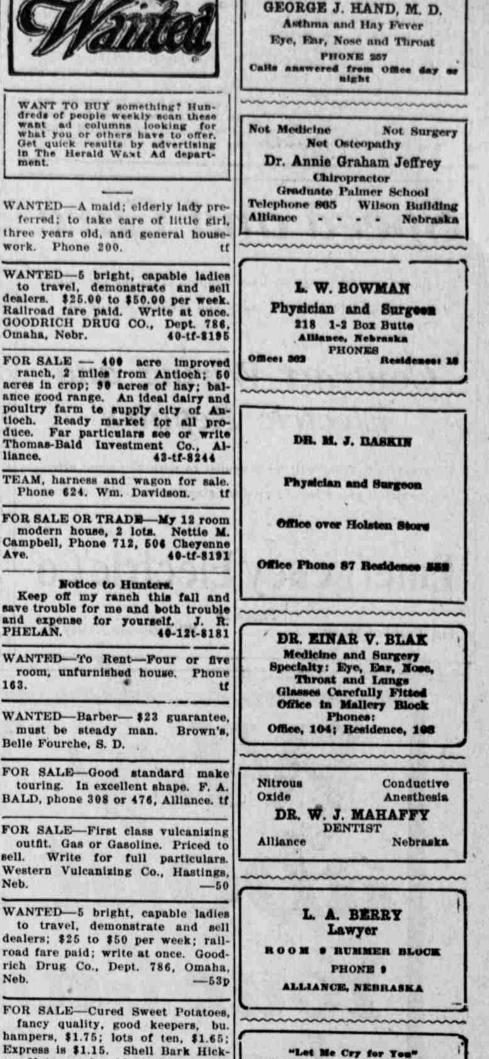
WANTED-Barber- \$23 guarantee, must be steady man. Brown's, Japan didn't fight in the war like Belle Fourche, S. D. some, but she was clever enough to

> FOR SALE-Good standard make touring. In excellent shape. F. A. BALD, phone 308 or 476, Alliance. tf

FOR SALE-First class vulcanizing 15-tf-6727 outfit. Gas or Gasoline. Priced to sell. Write for full particulars. Western Vulcanizing Co., Hastings, Neb.

> WANTED-5 bright, capable ladies to travel, demonstrate and sell dealers; \$25 to \$50 per week; railroad fare paid; write at once. Goodrich Drug Co., Dept. 786, Omaha, Neb.

FOR SALE-Cured Sweet Potatoes, fancy quality, good keepers, bu. hampers, \$1.75; lots of ten, \$1.65; Express is \$1.15. Shell Bark Hickory Nuts, per bu. \$3.00; Pecans, 25c per lb. All guaranteed good. Send FEELING GRIPPY? per lb. All guaranteed good. Send check. Wickham Berry Farm, Salem, Neb.



Notice to the owners of property held in the council chamber of said within Paving District No. 3 of the city on the 9th day of December, City of Alliance, in Box Butte Coun- 1919, at 8 o'clock p. m. to consider ty, Nebraska, the said district includ- such objections as may be made and ing and embracing the following de- filed as heretofore provided. Dated this 29th day of October, scribed property, to-wit: Lots 1 to 1919. 6 inclusive, block 9, original town of Alliance, Nebraska, and lots 13 to 18 inclusive, block 10, original Attest : town of Alliance, Nebraska; lots 12 to 29 inclusive in County Addition to the City of Alliance, Nebraska; (SEAL) lots 1 to 6 inclusive in block 7 second addition to the City of Alliance, Nebraska; lots 1 to 6 inclusive block 8, second addition to the City of Alliance, Nebraska; lots 1 to 9 inclu-

Notice is hereby given that by vir sive, block 3 second County Addition to the City of Alliance, Nebraska; order of sale made in the case wherelets 4 to 12 inclusive, block L, Nebraska Addition to the City of Alli-

ance, Nebraska; lots 7 to 11 inclusive, in block 4, second County Addi- Clawson, Ira Clawson, her husband, tion to the City of Alliance, Nebras- Robert Price, Robert Charles Spray Sheridan Addition to the City of Al- and Roy Pursel, her husband, and 333.33. Hance, Nebraska, and south half of Robert Warren Price and Eva Price, lot 3 and lots 4 to 5 inclusive, block his wife, and Daisy Price Porter and ter A. Ross, NE 1/4 of 15-28-47, \$2,-M, Nebraska Addition to the City Ray Porter, her husband, are defend- 333.33.

of Alliance, Nebraska.

You are hereby notified that said Judge of the District Court of Fronpaving district No. 3, which includes tier County, Nebraska, in which town of Hemingford, \$1,500.00. and embraces the property above de- Court said action is pending, said scribed, has been created by pas- order of sale being made on the 9th sage, approval, and publication of day of October, 1919, during the Oc-Ordinance No. 267 of the ordinances tober A. D. 1919 term of said Court: of the City of Alliance, Box Butte that the undersigned referee, H. D. County, Nebraska, as provided by Kempton, for that purpose being duly appointed by said Court on said law.

date will sell at public vendue to the You are further notified that if the owners of the record title represent- highest bidder for cash, at the front door of the post office in the village ing a majority of the abutting prop-erty owners in such district, shall brasks, in the afternoon of the 2nd lot 2, county addition to Alliance, ing a majority of the abutting propfile with the City Clerk within twenty days from the first publication of day of December, 1919, at the hour \$1,000.00. this notice, written objections to the of two o'clock, the following depaving of such district, said work scribed real estate so directed by said F. Miller, E14 of lots 7 and 8, block

shall not be done in such district judgment of partition and order of 2, original town of Alliance, \$2,ander said ordinance No. 267, but sale to be sold: said ordinance No. 267 shall be reeleven, township fifty-six, range fiftypealed. If such objections be not

filed against such district in the time two, west of the 6th P. M., in Box and manner aforesaid, the mayor and city council will forthwith proceed to construct such paving.

In advertising for bids for such paving, the mayor and council may provide for bids on different materials, and types of construction, and shall in addition provide for asking bids on any material or materials which may be suggested by petition of the owners of record title representing 25 per cent of the abutting property owners in such district, if Land Office at Alliance, Nebraska, such petition is filed with the City October 8th, 1919. Glerk before advertisment for bids

A meeting of the mayor and counthe following tract of land: cil of said City of Alliance will be

Mayor.

Lot 3. Section 18, Township 22 North, Range 45 West, NE 1/2 SE 1/2 Section 13, township 22 North, Range 46 West of the Sixth Principal Meridian.

Any persons claiming adversely the above-described land are advised to file their claims, or objections, on or before the time designated for sale. T. J. O'KEEFE, Register.

-55

REAL ESTATE TRANSFERS

Louis A. Twilegar, single, to John Wickman, lot 1, block 1, Hitchcock, Hills and Sndeker's addition to Alliance, \$1,200.00.

tue of a judgment of partition and Elizabeth Kroll, widow, to Ida Wykoff, lot 10, block 7, original in William James Price, Ada Price town of Alliance, \$1,300.00. Stewart, Dollie Price, Ellis and Nellie

Edwin Mattsen, single, to Chester Price are plaintiffs and Ida Price A. Ross, SE 1/4 10-28-47, \$2,333.33. Albert L. Mattsen, single, to Cheska; lots 2 to 4 inclusive, block A, a minor, and Myrtle Price Pursel ter A. Ross, SW 1/2 of 15-28-47, \$2,

to John Cavanaugh, lot 10, block 1,

Earl S. Wright and wife to W. S.

Acheson, lot 9, block 4, Fairview ad-

George W. Nation and wife to

Ida M. Jaqua and husband to C.

Frank Krejci and wife to Louis

Thomas J. O'Keefe and wife to

Susan Irene Hall and husband to

Lincoln Land company to Edmund

Edmund G. North and wife to Wil-

liam A. Coleman, lot 1, block 25,

Box Butte addition to Alliance,

Gregory, E% of SE% of 30-25-50,

Earl E. Baker and wife to J.

Kettleman, NE14 of 14-27-47, \$4,-

Jay O. Walker, E1 12-25-48, \$20,-

Jay O. Walker, NE1% of 26-25-49

G. North, lot 1, block 25, Box Butte

addition to Alliance, \$200.00.

Claudia B. Dole, lot F, subdivision of

South Alliance, \$290.00.

48, \$6,800.00.

650.00.

800.00.

000.00.

\$4.000.00.

\$300.00.

\$900.00

dition to Alliance, \$100.00.

usual. Samuel O. Hackenberg and wife

O a trite expression, but one never more applicable than it is to dark, tall timber—hickory and oak Dr. King's New Discovery. You will like the prompt, business-like way it loosens the phiegm-congest-ed chest, scothes the tortured throat, relieves an old or a new cold, grippe,

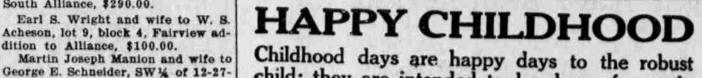
cough, croup. The kiddles can take it in perfect safety, too. No bad after effects. Standard half a century. 60c. and \$1.20 a bottle. At your druggist. Out here, on these vast prairies that stretch from the Mississippi river to the Rocky mountains, we have our towns, called by the warm and shady sounding names of Oak Hill, Hickory Siding, Maple Valley, Walnut Ridge **Don't Continue Constipated** and other timberiferous cognomenbut you can travel for miles in every

Don't let your bowels buildoze your system. Make them function regularly -keep the body cleansed of waste matter with Dr. King's New Life Pills. direction from any one of them and campfire. No wonder a lot of us are getting so we want to make the Yuma desert look as though it was

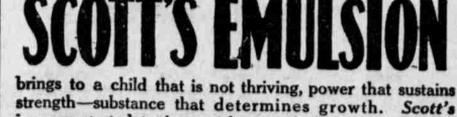
ter A. Ross, SW ½ of 15-28-47, \$2,-333.33. Villum A. Mattsen, single, to Ches-ter A. Ross, NE¼ of 15-28-47, \$2,-333.33. George F. Baker and wife to Julia Forsstrom, lots 13 and 14, block 25, town of Hemingford, \$1,500.00.

voice of this advice from the college boys, financial failures and investigation maniacs who get elections and appointments to go down to Washington and tell the country how to run itself .--- Record.

Neb.



child; they are intended to be days of growth.



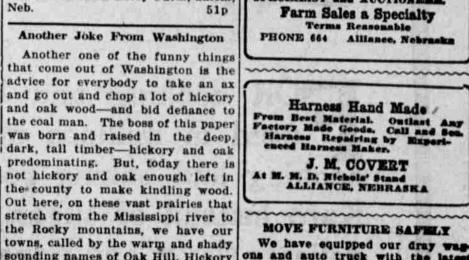
is concentrated tonic-nourishment which is readily assimi-

lated and transmuted into strength. Give Scott's Emulsion to growing children often.

The exclusive grade of cod-liver oil used in Scott's Emulsion is the famous "S. & B. Process." made in Norway and refined in our own American Laboratories. It is a guarantee of purity and palatability unsurpassed. Scott & Barna Blansfield, N. J. 10-28

PRUDENTIAL LIFE INSURANCE COMPANY First National Bank Bldg.

> J. A. PIERCE, Dist. Mgr. Insurance for the Whole Family-Ages 12 to 66.



HARRY P. COURSEY

LIVE STOCK and GENERAL SALDS

as and auto truck with the latent appliances for moving furniture without marring or scratching or deing damage. Up-to-date wagon pade will be used by us on all moving jobs. JOHN R. SNYDER, Phone 15. not find wood enough to kindle a \$7-tf-5950

