LEGAL ADVERTISING

ORDINANCH NO. 217

An ordinance of the City of Alliance created sewer district in said city of Alliance wherein a system of sewerage has been established to make connections therewith, and ment of costs for construction.

Butte County, Nebraska:

of the City of Alliance, Nebraska, Third street of said City: may by resolutions passed by of at least threevote the should be made.

resolution set out in the foregoing before said date and object to the section the City Clerk of said City construction of paving in said distshall notify the owner or owners of rict, the Mayor and Council will orthe property effected by said resolu- der said paving to be constructed and tion, of the passage of same, by eith- said district paved.

printed and published and of general circulation within the said City of Alliance, and if such property owners shall fail for thirty days after the completion of the service of said notice upon them to make such con- 31st, 1916. nections with the sewerage system against the property benefitted and for S½NE¼; SE¼NW¼, SE¼ Soc 34: NW¼NE¼, W¼ Section upon which said connections have Sec. 34; NW 14 NE 14, W 14 Section been made; said special tax to be 35, Township 23 North, Range 46 been made; said special tax to be col-West, Sixth Principal Meridian, has

after its passage, approval and publi- fore Register and Receiver U. S. eation according to law.

of April, 1916. Passed first reading April 19 1916.

Passed second reading April 19 1916.

Passed third reading April 19 1916.

PENROSE E. ROMIG, Mayor Attest:

Carter Calder,

City Clerk.

(SEAL) 20-4t-720-6760

NOTICE

In the District Court of Box Butte County, Nebraska William E. Snyder, Plaintiff,

Elsie G. Snyder, Defendant.

To Elsie G. Snyder, non-resident defendant: You are hereby notified that on the first day of December, 1915, William E. Snyder filed a petition against you in the District Court of Box Butte County, Nebraska, the object and prayer of which are to obtain a divorce from you on the grounds that you have been guilty of extreme cruelty towards the plaintiff, without just cause or provocation. You are required to answer said petition on or before Monday. the first day of May, 1916. WILLIAM E. SNYDER.

Plaintiff. Lee Basye, Attorney 15-5t-692-6690

NOTICE OF SHERIFF'S SALE

Dated April 12, 1916. L. A. BERRY, braska. (SEAL) County Judge.

providing a method to compel the E. H. Boyd & W. R. Metz, Attorneys. owners of property in any duly 19-51-715-6765

NOTICE

To the owners of lots, parts of lots Be it ordained by the mayor and Block 16, of the Original town of Al- braska. council of the City of Alliance, Box Hance, Box Butte County, Nebraska, and lying between the south line of You are hereby notified that the braska.

Mayor and Council of the City of Alfourths of the members of said coun- liance, Nebraska, will meet at the eil, compel any owner or owners of hour of 8 o'clock P. M. on the 15th ed premises, towit: Lot 4, Block 21, property in any duly created Sewer day of May, 1916, for the purpose of Box Butte Addition to Alliance, Ne-District within the City of Alliance, hearing and considering objections to wherein a system of newerage has the construction of paving in said been established and sewer mains Paving District Number One, and laid, to connect their property with that unless a majority of the owners said sewer mains, when it shall ap- of property abutting said district Box Butte Addition to Alliance, Nepear to them that such connections Number One file written objections with the City Clerk of said City of

Section 2. Upon the passage of the Alliance, or appear in person on or

er personal service or publication of said notice for a period of not less (SEAL) 19-5t-714-6766 PENROSE E. ROMIG, Mayor.

Serial No. 015223.

Notice for Publication Department of the Interior, U. S. Land Office at Alliance, Nebr., March braska,

Notice 's hereby given that Fredand mains, the Mayor and Council erick J. Keller, of Antioch. Nebr., ed premises, towit: Lots 3 and 4, shall cause such connections to be who, on Sept. 24th, 1912, made Block 22, Box Butte Addition to Allected as other special assessments. filed notice of intention to make fin- liance, Nebraska. Section 3. This ordinance shall al three year proof, to establish take effect and be in force from and claim to the land above described, be-Land Office, at Alliance, Nebraska, Block P, Sheridan Addition to Alli-Passed and approved this 19th day on the 26th day of May, 1916.

Claimant names as witnesses: Dr. J. V. Meyer, of Alliance, Nebr. Arthur H. Petersen, of Antioch, Nebr.; John H. Wait, of Thelma, Nebr.; Wm. Howe, of Antioch, Nebr. T. J. O'KEEFE, Register.

18-8t-709-6771

Serial No. 013006. Notice for Publication

Department of the Interior, U. S. Land Office at Alliance, Nebr., March 28th, 1916.

Notice is hereby given that Walter Langford, of Hemingford, Nebraska, who, on January 31st, 1911, made homestead entry, No. 013006, for NE¼ of Sec. 32, and NW¼ of Sec-tion 33, Township 26 North, Range 49 West 6th Principal Meridian, has filed notice of intention to make final five year proof, to establish claim to the land above described, before Register and Receiver U. S. Land office, at Alliance, Nebraska, on the 12th day of May, 1916.

Claimant names as witnesses Al Mabin, of Hemingford, Nebr. Frank Vaughn, of Alliance, Nebr. Floyd Trine, of Alliance, Nebr.; C. L. Hashman, of Alliance, Nebr. T. J. O'KEEFE, Register

Serial No. 015457.

18-6t-710-6770

Notice for Publication Department of the Interior, U. S. March 28th, 1916.

Land Office at Alliance, Nebraska, Notice is hereby given that Martha Notice is hereby given that by vir- A. Storey, of Alliance, Nebraska, tue of an Order of Sale issued by the who, on November 29th, 1912, made lish claim to the land above describhomestead entry, No. 015457, for Lots 1, 2, 3, and 4, Section 6, Township 22 north, Range 49 west of 6th proof, to establish claim to the land above described, before Register and Receiver of United States Land office, at Alliance, Nebraska, on the

ed premises, towit: Lot 6, Block 18, Serial No. 015265. Box Butte Addition to Alliance, Ne-

On the west side of Platte Avenue and adjoining the following described premises, towit: Lot 1, Block 21, Box Butte Addition to Alliance, Nebraska

On the west side of Platte Avenue or parcels of ground abutting and and adjoining the following describ- NE% : providing for notice and assess adjacent to paving district number 1, ed premises, towit: Lot 2, Block 21, Sec. 11, and N1/2 NW1/4; NW1/4 NE1/4 same being the alley intersecting Box Butte Addition to Alliance, Ne-

and adjoining the following describ- make final three year proof, to es-Section 1. The Mayor and Council Fourth street and the north line of ed premises, towit: Lot 3, Block 21, tablish claim to the land above des-Box Butte Addition to Alliance, Ne-

On the west side of Platte Avenue and adjoining the following describbraska.

On the west side of Platte Avenue and adjoining the following describ- 18-8t-708-6772 ed premises, towit: Lot 5, Block 21, braska.

On the west side of Platte Avenue and adjoining the following described premises, towit: Lot 6, Block 21, Box Butte Addition to Alliance, Nebraska.

On the west side of Platte Avenue and adjoining the following described premises, towit: Lot 1, Block 22, Box Butte Addition to Alliance, Nebraska.

On the west side of Platte Avenue and adjoining the following describ- idian, has filed notice of intention to ed premises, towit: Lot 2, Block 22, Box Butte Addition to Alliance, Ne-

On the west side of Platte Avenue and adjoining the following describ- on the 25th day of May, 1916. liance, Nebraska.

On the north side of West Fifth Street and adjoining the following described premises, towit: Lot 6. Block 20, Box Butte Addition to Al-

On the north side of West Fifth Street and adjoining the following described premises, towit: Lot 6, ance, Nebraska.

On the west side of Emerson Avenue and adjoining the following described premises, towit: Lot 1, Block 8, Sheridan Addition to Alliance, Nebraska.

On the west side of Emerson Avenue and adjoining the following described premises, towit: Lot 2, Block S. Sheridan Addition to Alliance, Nebraska

On the west side of Emerson Avenue and adjoining the following described premises, towit: Lot 3, Block S, Sheridan Addition to Alliance, Nebraska

Said sidewalks shall be constructed by the owners of said property without delay and in accordance with the specifications contained in Ordinances Nos. 111 and 126 of the city of Alliance, Nebraska.

April 15, 1916. CARTER CALDER,

20-51-718-6762 City Clerk

Serial No. 015462.

Notice for Publication Department of the Interior, U. S. Land Office at Alliance, Nebr., April 7th, 1916.

Notice is hereby given that Arthur Lee Brown, of Marple, Nebraska, who, on November 29th, 1912, made Homestead entry, No. 015462. for Lot 4, Section 3; Lot 1, Section 4; Twp. 27 N., R. 46 W.; W ½ SW ¼ Section 34, Township 28 North, Range 46 West of Sixth Principal Meridian, has filed notice of intention to make Three Year Proof, to estabed, before Register and Receiver, U. S. Land Office, at Alliance, Nebr., on the 10th day of June, 1916. Claimant names as witnesses M. A. Brown, of Marple, Nebr.; Robert Lochman, of Marple, Nebr.;

Notice for Publication Department of the Interior, U. S. Land Office at Alliance, Nebraska,

March 31, 1916. Notice is hereby given that James McKelvie, of Antioch, Nebr., who, on Sept. 30th, 1912, made homestead entry, Serial No. 015265, for E1/2 E½SE¼ Sec. 2, N%NE% Section 12, Township 26 North, Range 45 West, Sixth Principal Mer-On the west side of Platte Avenue Idian, has filed notice of intention to

cribed, before Register and Receiver, U. S. Land Office, at Alliance Nebr., on the 31st day of May, 1916. Claimant names as witnesses

'ost Office

mee phone, 65

Irie Coppernoli

Osteopaths

tes. Phone 20

Lou F. Gammon, Archie Collins, Ray Clifford, Edward Michael, all of Alliance, Nebr.

T. J. O'KEEFE, Register.

Serial No. 015554.

Notice for Publication

Department of the Interior, U. S. Land Office at Alliance, Nebraska, March 31, 1916 Notice is hereby given that Mrs. H. V. Oliver, formerly Cecil G. Jacks, of Alliance, Nebr., who, on Dec. 31st, 1912, made homestead entry, Serial No. 015554, for S½SE¼; SE¼ SW¼, Sec. 20; NE¼; NE¼NW¼, Section 29, Township 23 North, Range 48 West, Sixth Principal Mer-

make final three year proof, to establish claim to the land above described, before Register and Receiver U. S. Land Office, at Alliance, Nebraska,

Claimant names as witnesses: Otto Hagaman, James Underwood,

Harry I. Smith, George Hagaman, all of Alliance, Nebraska. T. J. O'KEEFE, Register.

18-St-711-6769 Serial No. 015429.

Notice for Publication

Department of the Interior, U. S. Land Office at Alliance, Nebraska, April 18th, 1916. Notice is hereby given that Her-

man Braeuniger, of Jennings, Nebraska, who, on December 21, 1912, made Homestead Application, No 015429, for W1/2 NE1/4, W1/2 SE1/4 W1/2, Sec. 14; E1/2 NE1/4, E1/2 SE1/4 of Section 15, Township 26 North Range 43 West of the 6th Principal Meridian, has filed notice of intention to make Three Year Proof, to establish claim to the land above described, before Register and Receiver, United States Land Office, at Alliance, Nebraska, on the 25th day of May, 1916.

Claimant names as witnesses: Emmet Green, of Strasburger, Nebraska; Charles E. Wilkinson, of Jennings, Nebraska; George DeBord, of Jennings, Nebraska; Roy Stoop, of Lakeside, Nebraska,

T. J. O'KEEFE, Register. 20-5t-719-6761

NOTICE TO CONTRACTORS Sealed proposals will be received by Carter Calder, city clerk, Alliance, Nebraska, until 8 o'clock p. m., mountain time, May 16, 1916, for the construction of a reinforced conrete reservoir of 500,000 gallons capacity, and necessary piping between eservoir and pumps.

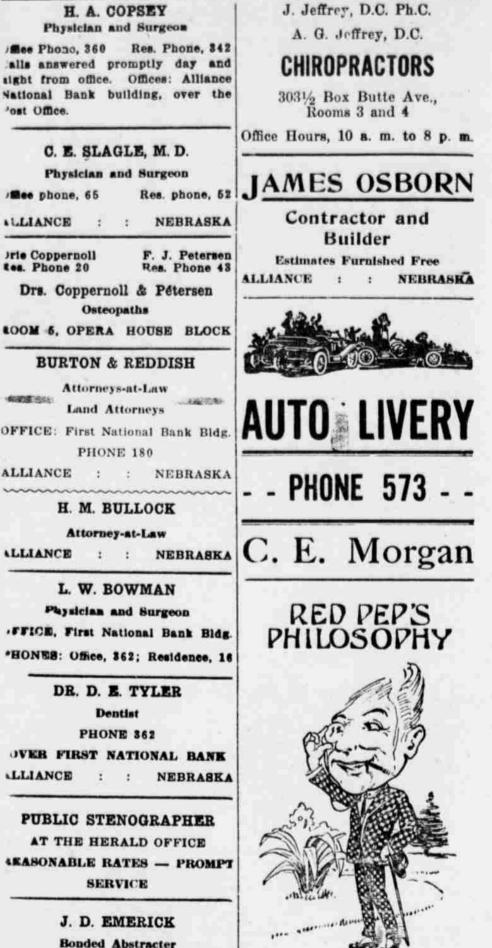
The engineers' estimates of cost re as follows:

For the reservoir complete, \$8750. For the pipe lines as shown \$1350. Each bid must be accompanied by a certified check for five per cent of bid made payable to the city treasurer as a guarantee of good faith.

seen and proposal blanks obtained at

the office of the water commissioner

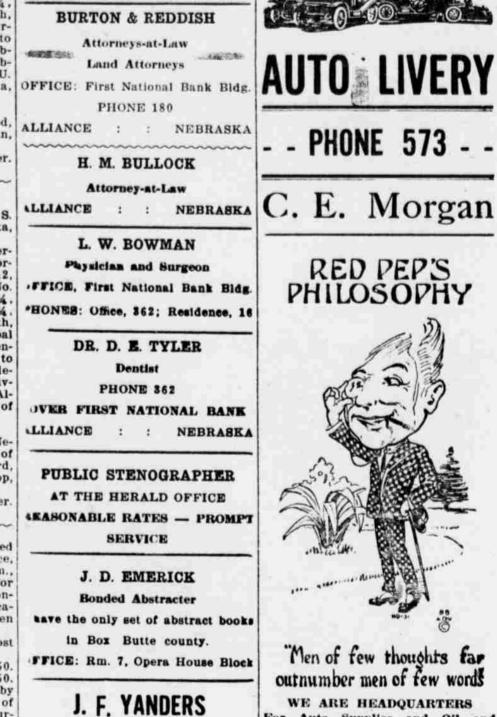
Plans and specifications may



PROFESSIONAL DIRECTORY

RATES: One-inch cards, 50 cents; two-inch cards, \$1.00

"Men of few thoughts far outnumber men of few words WE ARE HEADQUARTERS For Auto Supplies and Oil and



FAILOR and **HATTER**

PHONE: 664

1 1

DENTIST

Electrician

exterior views

QUALITY PORTRAITS

Alliance Art Studio

M. E. Grebe, Prop.

Phone Black 111

W.

Clerk of the District Court of Box Butte County, Nebraska, in an action wherein George A. Crim is Plaintiff, Principal Meridian, has filed notice and John Pelter and Arthur N. Smith of intention to make final three-year are defendants;

I will at 10-o'clock A. M. on the 15th day of May, 1916, at the west front door of the Court House in the city of Alliance, Box Butte County, Nebraska, offer for sale at public auction the following described lands and tenements, to-wit:

The Southeast Quarter (SE%) of Section Twenty-five (25). Township Twenty-six, North Range Fifty (50). West of the Sixth Principal Meridian, in Box Butte County, Nebraska. Given under my hand this 12th day of April, A. D. 1916.

C. M. COX, Sheriff.

Box Butte County, Nebraska Norval Bros. and B. F. Gilman, Attorneys for Plaintiff. 19-5t-717-6763

NOTICE OF FINAL REPORT

Estate of Patrick J. Carty, deceased, in County Court of Box Butte County.

The State of Nebraska, To all persons interested in said estate, take notice, that the administrator has filed a final account and report of his administration, and a petition for final settlement and discharge as such, which have been set for hearing before said court on May 13. 1916, at 10 o'clock A. M., when you may appear and contest the same. Dated April 12, 1916.

L. A. BERRY,

(SEAL) County Judge. E. H. Boyd & W. R. Metz, Attorneys. 19-5t-716-6764

NOTICE OF FINAL REPORT Estate of John Tiernan, deceased, in County Court of Box Butte County, Nebraska.

The State of Nebraska, To all persons interested in said estate, take notice, that the administrator has fil- the publication of this resolution. ed a final account and report of its constructed and laid to the establishadministration, and a petition for final settlement and discharge as such, which have been set for hearing before said court on May 13. 1916, at 10 o'clock A. M., when you braska. may appear and contest the same ..

16th day of May, 1916. Claimant names as witnesses: Glen Gentle, of Angora, Nebraska; Chris Anderson, of Alliance, Nebraska: Alvin Turman, of Angora, Nebraska; Martin Anderson, of Alliance, Nebraska. T. J. O'KEEFE, Register.

18-6t-705-6703

Serial No. 015346.

Notice for Publication

Department of the Interior, U. S. Land Office at Alliance, Nebraska. March 31, 1916

Notice is hereby given that Bert Mart, of Antioch, Nebr., who, on Nov. 23rd, 1912, made homestead entry Serial No. 015346, for E1/2 of Sec. 8. and W1/2 of Sec. 9, Tonwship 22 North, Range 45 West, Sixth Princi-9. Tonwship 22 pal Meridian, has filed notice of intention to make final three year proof, to establish claim to the land above described, before Register and Receiver, U. S. Land Office, at Alliance, Nebr., on the 31st day of May, 1916.

Claimant names as witnesses: Earl M. Wambaugh, of Orlando. Nebr.; Lester W. Beck, of Orlando, Nebr.; Ben Hollister, of Orlando, Nebr.; Charles L. McFall, of Antioch, Nebr.

T. J. O'KEEFE, Register. 18-8t-706-6687

NOTICE

To Kate M. Overman, John L. Overman, John C. Wright, James M. Leith, Theodore G. Waddell, Frank Garrett, Lincoln Land Company, Ellen Kent, George B. McGill, James P. Maxfield, Lucile H. Baumgardner, Samuel W. Jacoby, Beatrice Ellis. You and each of you are hereby notified that on the 11th day of Ap-

ril. A. D. 1916, the following resolutions were duly adopted by the City Council of Alliance, Nebraska, towit: RESOLUTIONS

Be it resolved by the Mayor and Council of Alliance, Nebraska, that a sidewalk be, within thirty days from ed grades;

On the west side of Platte Avenue and adjoining the following described premises, towit: Lot 5, Block 18 Box Butte Addition to Alliance, Ne

On the west side of Platte Avenue and adjoining the following describ-

C. A. Smothers, of Marple, Nebr.; N. Smothers, of Marple, Nebr. T. J. O'KEEFE, Register.

19-9t-713-6767

Serial No. 015897.

Notice for Publication Department of the Interior, U. S. Land Office at Alliance, Nebr., Apr 7th. 1916.

Notice is hereby given that Charles E. Howe, of Antioch, Nebraska, who. on April 24th, 1913, made Homestead entry, No. 015897, for W1/2 SW1/4, Section 5; S1/2SE1/4, Section 7: NW 4 NW 4, S12 NW 4, SW 4 NE 4, S4 Section 8, Township 23 North, Range 45 West of Sixth Principal Meridian, has filed notice of intention to make Three Year Proof, to first day of May, 1916, the petition establish claim to the land above described, before Register and Receiver, U. S. Land Office, at Alliance Nebr., on the 13th day of June, 1916 Claimant names as witnesses:

C. E. Clough, of Alliance, Nebr. W. Beck, of Lakeside, Nebr.; J. W Howe, of Antioch, Nebr.; Howard Beck, of Antioch, Nebr.

T. J. O'KEEFE, Register. 19-91-712-6768

Serial No. 015320.

Notice for Publication

Department of the Interior, U. S. Land Office at Alliance, Nebraska, March 31, 1916.

Notice is hereby given that Mary M. Radley, of Alliance, Nebraska. who, on October 31, 1912, made homestead entry, No. 015320, for N ½; SW ½; N ½ SE ½; SW ½ SE ½; Section 1, Township 22 North, Range 48 West, Sixth Principal Meridian, has filed notice of intention to make final three year proof, to establish claim to the land above described, before Register and Receiver, U. S. Land Office, at Alliance, Nebr., on the 5th day of June, 1916.

Claimant names as witnesses: James Lawrence, Charles Snow,

Arvilla Snow, Edward North, all of Alliance, Nebraska. T. J. O'KEEFE, Register.

18-9t-707-6773

NOTICE

Bids will be received by the City Council for laying of sewer in Sewer District No. 34. Plans and specifiations may be seen at office of city cierk. Bids close at 8 o'clock p. m. May 9, 1916.

CARTER CALDER, City Clerk. 20-41-6885

of the city of Alliance, or at the office of Engineers Grant & Fulton, 505 Bankers Life Building, Lincoln, Nebraska. Bidders desiring copies of the plans and specifications for their own use may obtain the same from the engineers upon payment of \$2.50. The city council reserves the right to reject any or all bids. By order of the city council, April 24, 1916. CARTER CALDER. **City Clerk** 21-3t-6894 NOTICE In the County Court of Box Butte County, Nebraska LLIANCE In the Matter of the Estate of Francis M. Watson, deceased TO ALL PERSONS INTERESTED IN THE ESTATE OF THE ABOVE NAMED DECEDENT: You will take notice that on the of George W. Watson was filed in las Administered this court alleging that the said Francis M. Watson died on the 23rd day of May, 1910, at Atchison, Kan-ALLIANCE sas; that said decedent owned an interest of inheritance in the following described real estate, to-wit: The PHONE: 233. east 23 feet of lot 9 and lots 10 and 11 in Block lettered "V" in Sheridan Addition to the town, now City of Alliance, Box Butte County, Nebraska, according to the recorded plat thereof; that the said petitioner is the owner of an undivided one-fourth interest in said real estate; that the said decedent left no will but died intestate, and that more than two ALLIANCE years have expired and that no application for administration of his estate has been made within the State of Nebraska, and prays for a decree determining succession to said real estate.

Said petition will be for hearing at the county court room in Alliance in said county on the fourth day of June, 1916, at 10 o'clock, A. M. Dated this 1st day of May, 1916.

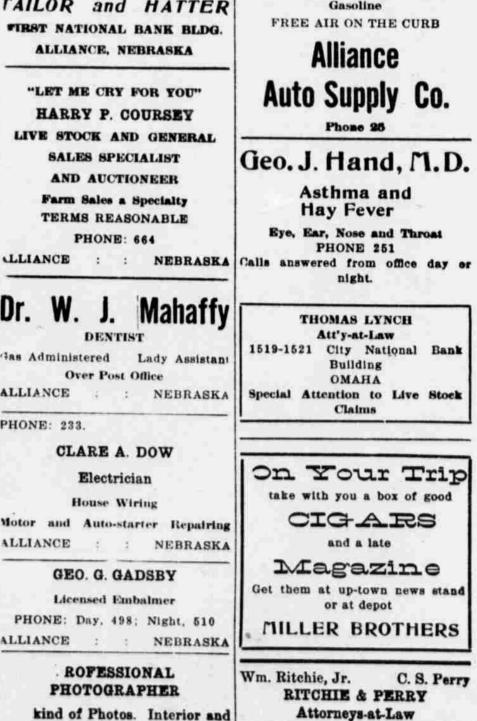
L. A. BERRY, (SEAL) County Judge. LEE BASYE, Attorney. may 4-25

It Will Pay You to become a regu-

lar advertiser in AMES M. KENNEDY, DENTIST First National Bank Building, Alliance, Nebr. Phones: Office, 23; Res-= This Paper = dence, Black 10. Nitrous Oxide adninistered.

14 East 4th.

ALLIANCE : :



BRIDGEPORT, NEBRASKA Office in Lincoln, 1411 O St., first Wednesday of Each Month

WHEN INOMAHA VISIT THE 'Omaha's Fun Centre" gayety ' Brand New Show MUSICAL BURLESQUE Clean, Classy Entertalumant. Excrybody Goss. Ask Anybody LADIES' DIME MATINEE DAILT DON'T GO HOME SAYING: I DIDN'T VISIT THE GAYETY