#### Serial No. 09218

Notice for Publication Department of the Interior, U. S. Land Office at Alliance, Nebraska,

LEGAL ADVERTISING

June 2, 1913. NOTICE is hereby given that

HERMAN N. DABLER,

of Ellsworth, Nebraska, who, on June 30, 1909, made Homestead En-try, Serial No. 09218, for S12NW14, S12NE14, S14, Sec. 6; SW14NW14, W12SW14, Sec. 5, and NW14NW14, Sec. 8, in Twp. 24 N., Rg. 43 W., of Stath Definition. Maridian has filed Sixth Principal Meridian, has filed notice of intention to make final three-year Proof, to establish claim to the land above described, before Register and Receiver, U. S. Land Office, at Alliance, Nebraska, on the 16th day of September, 1913.

Claimant names as witnesses: Willfam R. Christie, Ralph B. Shrewsbury, Harry C. Merrick, and Floyd J. Counts, all of Ellsworth, Nebraska:

W. W. WOOD, Register.

#### 26-81-258-2233.

#### Serial No. 010232

#### Notice for Publication

Department of the Interior, U. S. Land Office at Alliance, Nebraska, June 2, 1913.

#### NOTICE is hereby given that

RALPH B. SHREWSBURY

of Ellsworth, Nebraska, who, on Ocober 29, 1909, made Homestead En-ry, Serial No. 010232, for W1/2NW try, Serial No. 010232, for W2NW 14, W2SW14, Sec. 4; E14 and E14 NW14 and E14SW14, Sec. 5, Twp. 24N., Rg. 43W., of Sixth Principal Meridian, has filed notice of intention to make final three-year Proof, to establish claim to the land above described, before Register and Re-ceiver, U. S. Land Office, at Alliance, Nebraska, on the 16th day of September, 1913.

Claimant names as witne Herman N. Dabler, of Elisworth, Nebraska, William R. Christie, of Elisworth, Nebraska, Whittier Welch of Lakeside, Nebraska, and Floyd J. Counts, of Elisworth, Nebraska. W. W. WOOD, Register.

26-8t-257-2332.

#### Serial No. 014172

#### Notice for Publication-Isolated tract

Public Land Sale

Department of the Interior, U. S. Land Office at Alliance, Nebraska, May 21, 1913.

NOTICE is hereby given that, as directed by the Commissioner of the General Land Office, under provi-sions of Acts of Congress approved June 27, 1906 (34 Stats., 517), and March 2, 1907 (34 Stats., 1224), pur-suant to the application of

#### VICTOR E. COVALT

Serial No. 014172, we will offer a t public sale, to the highest bidder, but at not less than \$3.60 per acre, at 9 o'clock a. m., on the 30th day of July next, at this office, the fol-lowing tract of land: Lot 4, sec. 33, tp. 22 N., rg. 47 W., 6th P. M. (21-11 acres) .11 acres).

**NOOD**, Register. ELLIS, Receiver. З. 28-61-262-2268.

LEGAL ADVERTISING TO ALL TO WHOM IT MAY CONCERN County Clerk's Office, Box Butte County, Nebraska. To T. W. Tallman, J. B. Black-stone, Fred W. Anderson, Wilber F. Patterson, P. H. Dillon, C. H. Church-ill, Benjamin E. Johnson, W. D. Mar-shall, Lincoln Land Company, William Sanmann, Jerusha E. Baxter, S. M. Stevens, Nellie Kicken, Joseph Jones, George H. Sutton, Susie R. Frazier, Henry Mauler, Mary J. Vaughn, Leonard A. Weyers, Julian R. Rob-erts, C. W. Gillin & A. S. Gillin, J. H. Morrison, Grand Island and Wyom

Shepherd, Leonard Sampy, George W. Loer, Ellsworth Vaughn, Allie Mabin, Lyman B. Cornell, and William D. Masshall

Marshall. The Commissioner appointed to lo-cate a road, commencing at the southeast corner of section thirteen Nebraska; Ray Clifford, of Alliance, (13), between section thirteen (13), Nebraska; C. C. Joy, of Alliance, Neand twenty-four (24) in township braska. twenty-six (26), North range fortyeight (48), W., thence west on sec- 28-8t-2274-266. tion line to the southwest corner of section eighteen (18) in township twenty-six (26), North range forty-nine (49), W. between sections township twenty-six (26), North range June 18, 1913. forty-nine (49), West, has reported in favor of the establishment thereof and all objection thereto or claims for damages must be filed in the office of the County Clerk on or be-

fore noon of the 29th day of July, 1913, or such road will be established without reference thereto. Dated this 23rd day of May, A. D. 1913. M. S. HARGRAVES, County Clerk.

25-51-249-2197

### Serial No. 014238

visions of Acts of Congress approv-ed June 27, 1906 (34 Stats., 517), and March 2, 1907 (34 Stats., 1224), pursuant to the application of

GERTRUDE WILLIAMS

Any persons claiming adversely the above-described land are advised to file their claims, or objections, on or before the time designated for sale.

W. W. WOOD, Register. H. J. ELLIS, Receiver. 27-5t-261-2255.

Every Meritol preparation is right or we will make it right. We know Any persons claiming adversely the above-described land, are advised to file their claims, or objections, on or before the time designated for J. Brennan. Adv-A-41-Jun 5-26.

Serial No. 015984 Pyle, and Guy Sigman, all of Alliance Nebraska. Notice for Publication Department of the Interior, U. S. Land Office, at Alliance, Nebraska, 28-8t-263-2265. June 16, 1913. Notice is hereby given that Serial No. 015155.

LEGAL ADVERTISING

H. Morrison, Grand Island and Wyom final five-year Proof, to establish ing Central Rail Road Company, Effie claim to the land above described, A. Wells, William Mabin, Mary Jane before Register and Receiver, Unit-

Claimant names as witnesses:

W. W. WOOD, Register.

Serial No. 02795

Notice for Publication nine (49), W. between sections eighteen (18), and nineteen (19), in Land Office at Alliance, Nebraska,

> NOTICE is hereby given that HOWARD W. JAMESON,

of Long Lake, Nebraska, who, on December 29, 1998, made Homestead Entry, Serial No. 02795, for NE<sup>1</sup>/<sub>4</sub> NE<sup>1</sup>/<sub>4</sub>, Lot 2, Section 2, T. 26 N., SE<sup>1</sup>/<sub>4</sub>NE<sup>1</sup>/<sub>4</sub>, NE<sup>1</sup>/<sub>4</sub>SE<sup>1</sup>/<sub>4</sub>, Section 34; and S<sup>1</sup>/<sub>2</sub>NE<sup>1</sup>/<sub>4</sub>, N<sup>1</sup>/<sub>2</sub>SE<sup>1</sup>/<sub>4</sub>, N<sup>1</sup>/<sub>2</sub>SW<sup>1</sup>/<sub>4</sub>, SW<sup>1</sup>/<sub>4</sub>SW<sup>1</sup>/<sub>4</sub>, S<sup>1</sup>/<sub>2</sub>NW<sup>1</sup>/<sub>4</sub>, SE<sup>1</sup>/<sub>4</sub>SW<sup>1</sup>/<sub>4</sub>, SW<sup>1</sup>/<sub>4</sub>SW<sup>1</sup>/<sub>4</sub>, S<sup>1</sup>/<sub>2</sub>NW<sup>1</sup>/<sub>4</sub>, SE<sup>1</sup>/<sub>4</sub>SW<sup>1</sup>/<sub>4</sub>, and S<sup>1</sup>/<sub>2</sub>SE<sup>1</sup>/<sub>4</sub>, Section 35, Township 97 North Person 46 Wast of Sixth

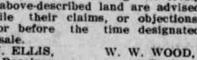
Serial No. 09336. And-

JOHN A. CAMPBELL,

Serial No. 014238, we will offer at public sale, to the higest bidder, but at not less than \$3.75 per acre, at Nine o'clock a. m., on the Sixteenth following tract of land: NE¼NW¼ Sec. 11, Tp. 22 N., and SW¼SW¼ Sec. 29, Tp. 23 N., R. 49 W. 6th P. M. tion to make final three-year proof, to establish claim to the land above described, before Register and Re-ceiver, U. S. Land Office, at Alli-ance, Nebraska, on the 29th day of September 1913

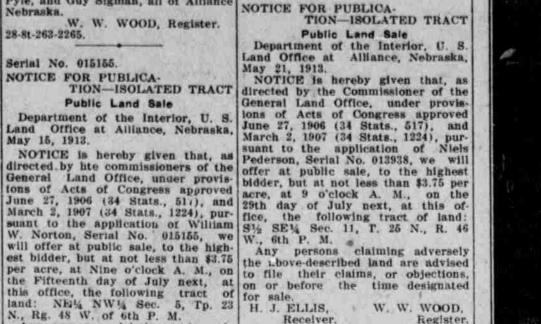
Claimant names as witnesses: Howard W. Jameson, of Long Lake, Nebraska; Lew Gammon, of Long Lake, Nebraska, D. H. Farrow, of Long Lake, Nebraska; Frank Brown, of Alliance, Nebraska. 28-8t-260-2245 Register

est bidder, but at not less than \$3.75 the Lbove-described land are advised per acre, at Nine o'clock A. M., on the Fifteenth day of July next, at this office, the following tract of land: NE<sup>1</sup>/<sub>4</sub> NW<sup>1</sup>/<sub>4</sub> Sec. 5, Tp. 23 N., Rg. 48 W. of 6th P. M. Receiver. Any persons claiming adversely 25-2184-9t-246 the above-described land are advised to file their claims, or objections, Serial No. 01185; before the time designated on OF for sale. H. J. ELLIS. W. W. WOOD, - Receiver. Register. 25-2189-71-247 May 29, 1913. NOTICE is hereby given that Serial No. 014307. ka, who, on June 17, 1910, made NOTICE FOR PUBLICA. Homestead Entry, Serial No. 011887, TION-ISOLATED TRACT Public Land Sale Department of the Interior, U. S. Tion-ISOLATED TRACT Public Land Sale Department of the Interior, U. S. Tion-ISOLATED TRACT Public Land Sale Department of the Interior, U. S. Tion-ISOLATED TRACT Signwig, Sec. 25; SignEig Signwig, Sec. 25; Signwig, Sec. 25; Signwig, Sec Land Office at Alliance, Nebraska, ridian, has filed notice of intention May 17, 1913. NOTICE is hereby given that, as establish claim to the land above deand S<sup>1</sup>/<sub>2</sub> SE<sup>1</sup>/<sub>4</sub>, Section 35, Township 27 North, Range 46 West of Sixth Principal Meridian, has filed notice of intention to make final three-year of a three-year Serial No. 014238
Notice for publication—isolated tract Public land sale.
Department of the Interior. U. S. Land Office at Alliance, Nebraska, May 17, 1913.
NOTICE is hereby given that, as directed by the Commissioner of the General Land Office, under pro-visions of Acts of Congress approv-d June 27, 1906 (34 Stats., 517), and March 2, 1907 (34 Stats Any persons claiming adversely



Register.

invitations are out for the marri age of Miss Stella Witham, daugh-ter of Mr. and Mrs. E. C. Witham, of Bethany, Nebraska, and Jay E. Hall of The Herald force, on Thurs-day afternoon, July 3rd, at the home of the bride's parents.



Notice for Publication Department of the Interior, U.S.

LEGAL ADVERTISEMENTS

Serial No. 013938,

Land Offoce at Alliance, Nebraska,

Frank Kicken, of Ellsworth, Nebras-



A horse, attached to Newberry's delivery wagon, became scared, at the depot Tuesday noon and started

at full speed across the platform. He was headed off and ran north along Box Butte avenue, being stopped by a dozen men at the bank corner. No one was hurt.

Joe Reardon, who has been visit- W. J. Diamond, of ing his relatives in this city, and to Bingham Monday.



Alliance boy who meets Chas. Kelley of Cheyenne in 10 round boxing exhibition Thursday night. Ladies especially invited.

who is connected with the Hartford to make final three-year Proof, to Steam Boiler Insurance Company; started bcak east Tuesday at noon. He will stop at several points in western and central Nebraska before going into Omaha, his headquarters.

> Mrs. W. M. Grieb, of Deadwood, who has been visiting her sister here, has gone to Denver to visit friends.

While driving in the country Monday, H. P. Coursey had the misfor-tune to break off the rear axle on the left side of his automobile.

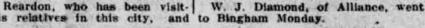
Miss Gladys Robinson, of Broken Bow, arrived today to be the guest of Miss Vivian Holloway for a few days.

Grace Duncan had an operation performed, Monday morning.

Frank Middleton had an operation performed last Saturday.

Frank Rogle had an operation performed, on the 20th.

W. M. Robinson, manager of the piano department of Orkin Brothers, returned to Omaha Tuesday noon, after spending three days in Alliance and on his farm west of town.



sale H. J. ELLIS,

the above-described land are advised to file their claims, or objections, on or before the time designated

LEGAL ADVERTISING

James Coby, Bert Rodgers, C. E.

Public Land Sale

Department of the Interior, U. S.

Land Office at Alliance, Nebraska,

NOTICE is hereby given that, as

directed by hte commissioners of the

ions of Acts of Congress approved

NOTICE FOR PUBLICA-

May 15, 1913,

W. W. WOOD, Register.

TION-ISOLATED TRACT

Receiver 25-2182-8t-245

Serial No. 013992

Notice for Publication-Isolated tract Public Land Sale.

-#101 #U114

Department of the Interior, U. S. Lanu Office at Alliance, Nebraska,

May 19, 1913. NOTICE is hereby given that, as directed by the Commissioner of the General Land Office, under provisi-June 27, 1906 (34 Stats., 517), and March Z, 1907 (34 Stats., 517), and March Z, 1907 (34 Stats., 1224), pur-suant to the application of

#### LIDA PEER

LIDA PEER Serial No. 013992, we will offer at public sale, to the highest bidder, but at not less than \$3.50 per acre, at wine o'clock a. m., on the 22nd day of July next, at this office, the fol-lowing tract of land: SW4 SE4 of Sec. 9, T. 21 N., R. 48 W., 6th P. M. Any persons claiming adversely the above-described land are advised to file their claims, or objections, on or before the time designated for sale. W. W. WOOD, Register. H. J. ELLIS, Receiver. 26-71-252-2218.

26-71-252-2218.

#### Serial No. 013024

Notice for Publication Department of the Interior, U. S. Land Office at Alliance, Nebraska, May 29, 1913.

NOTICE is hereby given that

notice of intention to make final three year Soldiers' Proof, to estab-lish claim to the land above describe tefore Register and Receiver, U. S. Land Office, at Alliance, Nebraska, on the 9th day of September, 1913.

Claimant names as witnesses: L. M. Krell, of Hewett, Nebraska

Frank Johnston, of Antiloch, Nebras-ka, James Gibney, of Hewett, Nebras ka and William Howe, of Hewett, \$20,000 PRIZES FOR W. W. WQOD,

Register

26-St 255-2222.

IT PAYS TO ADVERTISE

Serial No. 011482 Notice for Publication Department of the interior, U. S. Land Office at Alliance, Nebraska,

June 9, 1913. NOTICE is hereby given that

JAMES F. UNDERWOOD

Alliance. Nebraska, who, of on April 30, 1910, made Homestead En-try, Serial No. 011482, for SW4/NW 14, W4/SW4, section 4; N4/SW4. SE%, section 5; and N½NE%, section 9 tion 8; and NW4NW4, section 9, in township 23 north, range 49 west of Sixth Principal Meridian, h a s filed notice of Intention to make fi-nal three-year Proof, to establish claim to the land above described, before Register and Receiver, U. S.

Land Office, at Alliance, Nebraska, on the 19th day of September, 1913. Claimant names as witnesses: Charles C. Coker, W. S. Coker, Frank Palmer, and Fred Robbins, all of Alliance, Nebraska.

W. W. WOOD,

28-8t-264-2266.

Serial No. 0195

Notice for Publication Land Office at Alliance, Nebraska, June 10, 1913. June 16, 1913.

NOTICE is hereby given that

ELIZA J. HICKS

tember 8, 1908, made Homestead En-try, Serial No. 012006, for Lots 5 and 6, SW<sup>1</sup><sub>4</sub>SE<sup>1</sup><sub>4</sub>, section 11; lots 1, 2, and E<sup>1</sup><sub>2</sub>NW<sup>1</sup><sub>4</sub>, sec. 18; and lots ed States Land Office, at Alliance, Nebraska, on the 24th day of Septem-ber, 1913. ber, 1913.

Claimant names as witnesses: Eugene Thompson, of Antioch, Nebraska; Lee McLaughlin, of Alliance, braska; and Hans Wiese, Sr., of

Nebraska; Arthur Feagin, and Edith Hicks, both of Cleman, Nebraska. W. W. WOOD, Register.

2220-253-28-81.

HYDROAEROPLANES

(By the United Press) PARIS, June 25.-Government of-ficials announced today that there

H. Efflott, secretary completed a set of proposed universal traffic rules reforms which will be sent to every city in the country. The rules are expected to result in safer con-ditions on city streets and country ditions on city streets and country difference conditions, will be purchased for stoppole.

IT PAYS TO ADVERTISE

Notice for Publication-Isolated tract Public Land Sale Department of the Interior, U. S.

Land Office at Alliance, Nebraska, May 15, 1913.

Serial No. 015473

May 15, 1913. NOTICE is hereby given that, as directed by the Commissioner of the General Land Office, under provisi-ons of Acts of Congress approved June 27, 1906 (34 Stats., 517), and March 2, 1907 (34 Stats., 1224), pur-suant to the application of

#### **IRA S. JOHNSON**

Serial No. 016473, we will offer at public sale, to the highest bidder, but at not less than \$3.50 per acre, at Nine o.clock a. m., on the Fifteenth

Any persons claiming adversely the above-described land are advised to the bove described land are advised to file their claims, or objections, on or before the time designated for sale, W. W. WOOD, Register, H. J. ELLIS, Receiver. 26-6t-256-2228

Serial No. 012006

Register.

Notice for Publication

Notice for Publication Department of the Interior, U. S. Land Office at Alliance, Nebraska, NOTICE is hereby given that

MARSHALL J. ROCKWELL

of Hemingford, Nebraska, who, of Cleman, Nebraska, who, on Sep- July 21, 1910, made Homestead En or Hewett, Nebraska, who on Febru-ary 9, 1911, made Homestead Entry, Serial No. 013024, for S<sup>1</sup>/<sub>2</sub>SE<sup>1</sup>/<sub>4</sub>, sect. 21; W<sup>1</sup>/<sub>2</sub>NW<sup>1</sup>/<sub>4</sub>, section 27; NE<sup>1</sup>/<sub>4</sub>, and N<sup>1</sup>/<sub>4</sub>NW<sup>1</sup>/<sub>4</sub>, E<sup>1</sup>/<sub>2</sub>SE<sup>1</sup>/<sub>4</sub>, Sw<sup>1</sup>/<sub>4</sub>SE<sup>1</sup>/<sub>4</sub>, sect of SW<sup>1</sup>/<sub>4</sub>, and NW<sup>1</sup>/<sub>4</sub>SE<sup>1</sup>/<sub>4</sub>, Section 28 in township 23 N., Range 46 W., of Sixth Principal Meridian, has filed notice of intention to make final three-year Proof, to establish claim to the land above described, before Register and Receiver, Unit-cet verse Solution to make final Nebracka Land Office, at Alliance

Claimant names as witnesses William Hawkins, Jerry A. Wells, James T. Nabb, all of Alliance, Ne-Hemingford, Nebraska.

Register

UNIVERSAL TRAFFIC RULES (By the United Press) NEW YORK, June 25.—Frederick H. Elliott, secretary of the Interna-tional Travel Club today completed in and it will be a hydrone, on August with \$20,000 in prizes. The ministry of the marine contributed \$16,000 and the French Aero Club contributed the remaining \$10,000. The winning machine and motor must be of machine and motor must be of the marine contributed it will be the remaining \$10,000. The winning the present of intention the present of the p to make Final Commutation Proof. to establish claim to the land above described, before Register and Receiver, United States Land Office, at Alliance, Nebraska, on the 30th day of July, 1913. Claimant names as witnesses

# BIG SA at DENTON'S VARIETY STORE THIS WEEK

Ladies' hose, all colors, 15c, now 10c Men's hose, all colors, 15c, now 10c Ladies' vests, 10c Ladies' union suits, 30c

Aprons from 20c to 50c Ribbons, 2<sup>t</sup> to 4 inches, all for 10c Post Cards, 1c each Parasols from 20c to 50c Tea and Coffee Pots, 10c each All other household utensils at reduced prices

## Fireworks

mmmmm

of all kinds at reasonable prices. Since there is no Fourth of July celebration in Alliance this year, let the children make the noise this week

mmmmm

Candy, 10c lb. The famous Red Band Candy

Serial No. 012452. Notice for Publication Department of the Interior, U. S. Land Office at Alliance, Nebraska, June 18, 1913. NOTICE is hereby given that

W. W. WOOD, 28-81-265-2267.